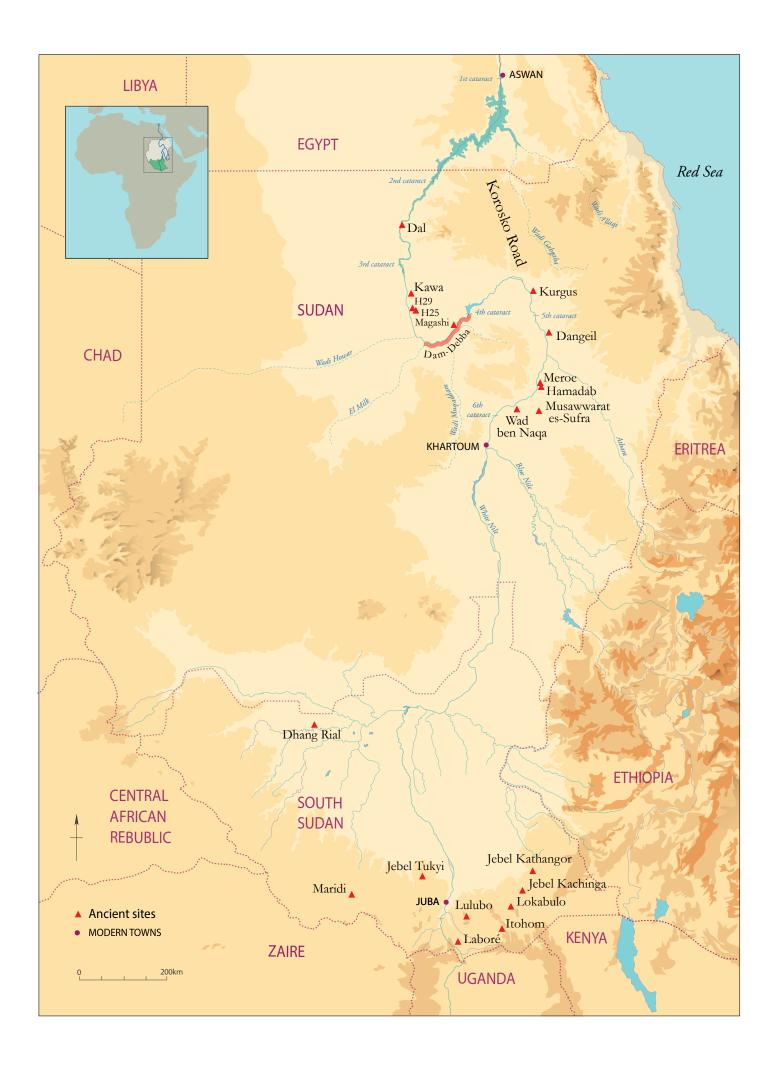
SUDAN & NUBIA

The Sudan Archaeological Research Society

Bulletin No. 18







SUDAN & NUBIA

The Sudan Archaeological Research Society



Bulletin No. 18

2014

Contents

Kirwan Memorial Lecture

From Halfa to Kareima: F. W. Green in Sudan W. Vivian Davies	2		
Reports			
Animal Deposits at H29, a Kerma Ancien cemetery in the Northern Dongola Reach Pernille Bangsgaard	20	The graffiti of Musawwarat es-Sufra: current research on historic inscriptions, images and markings at the Great Enclosure <i>Cornelia Kleinitz</i>	. 93
Kerma in Napata: a new discovery of Kerma graves in the Napatan region (Magashi village) Murtada Bushara Mohamed, Gamal Gaffar Abbass Elhassan, Mohammed Fath Elrahman Ahmed and Alrashed Mohammed Ibrahem Ahmed		Meroitic Hamadab – a century after its discovery Pawel Wolf, Ulrike Nowotnick and Florian Wöß	104
		Post-Meroitic Iron Production: initial results and interpretations	121
The Korosko Road Project Recording Egyptian inscriptions in the Eastern Desert and elsewhere W. Vivian Davies	30	Jane Humphris Kurgus 2012: report on the survey Isabella Welsby Sjöström	130
		The 2014 season of excavations at Kurgus	
Preliminary report on some New Kingdom amphorae from the Korosko Road	44	Excavations in the cemetery, site KRG3 Scott D. Haddow	138
Philippe Ruffieux and Mahmoud Suliman Bashir The Qatar-Sudan Archaeological Project in the Northern Dangels Beech		Excavations in the fort, site KRG2 Matthew Nicholas	148
the Northern Dongola Reach Introduction Derek A. Welsby and Ross I. Thomas	47	QSAP Dam-Debba Archaeological Survey Project (DDASP). Preliminary report on the NCAM mission's first season, 2013-2014	156
Excavations within the Kushite town and cemetery at Kawa 2013-14 Derek A. Welsby	48	Mahmoud Suliman Bashir Archaeology in South Sudan past and present:	165
El-Eided Mohamadein (H25): a Kerma, New Kingdom and Napatan settlement on the Alfreda Nile	58	Gordon's fort at Laboré and other sites of interest Matthew Davies	
Ross I. Thomas		Miscellaneous	177
Dangeil 2013-14: porches, ovens and a glimpse underground Julie R. Anderson, Mahmoud Suliman Bashir and Salah Mohamed Ahmed	69		
The Kushite cemetery of Dangeil (WTC): preliminary analyses of the human remains <i>Anna Pieri</i>	78	Front cover: Examining the pharaonic inscriptions at Khashm el-Bab on the Korosko Road, November 2013	
Wad ben Naga: a history of the site Pavel Onderka	83	(photo: D. A. Welsby). Sudan & Nubia is a peer-reviewed journal	



The Korosko Road Project

Recording Egyptian inscriptions in the Eastern Desert and elsewhere

W. Vivian Davies

The Korosko Road project (KRP) took place during a three week period in November-December 2013. The main aim was to build on discoveries made in the gold-mining regions of the Sudanese Eastern Desert, at Umm Nabari and along the Korosko Road and other routes, by the Centro Ricerche sul Deserto Orientale (CeRDO), directed over many seasons by Alfredo and Angelo Castiglioni. We focused in particular on the sites containing Egyptian inscriptions, which are identified as B, E, F, G, H, I, L and M on the CeRDO map of the region (Plate 1) (Castiglioni and Castiglioni 2006, 178;

2007, 18, fig. 1; Castiglioni et al. 2010, 269, fig. 19),3 all also conspicuous for the presence of native rock-drawings, mostly of animals (especially cattle), often in great profusion. Owing to their uneven state of preservation, many of the inscriptions have proved difficult to interpret from the published photographs. With the generous help of the Castiglioni brothers, who provided us with GPS co-ordinates and images of the landscape, we located the sites and were able to make a new, reasonably detailed record of the inscriptions. In addition, after diverting to Wadi Halfa for provisions, we took the opportunity, before returning to the desert, to visit sites along the Batn el-Hajar. I present here the preliminary epigraphic results of our tour,4 starting and ending at Abu Hamed, the route of which is recorded in Plate 2.5 As part of the project, archaeological survey, led by Derek Welsby, was also carried out at various points along the route, one important result of which is reported on by Philippe Ruffieux and Mahmoud Suliman (see below pp. 44-46).



Plate 1. CeRDO map of Eastern Desert identifying ancient routes and sites with Egyptian inscriptions (courtesy Alfredo and Angelo Castiglioni).

¹ The work, organized jointly by SARS and the British Museum, was carried out with the permission and encouragement of Dr Abdelrahman Ali, Director General of NCAM. The team consisted of Vivian Davies (Director, epigrapher), Mahmoud Suliman (archaeologist, representing NCAM), Philippe Ruffieux (ceramic specialist), Bert Verrept (epigrapher), Derek Welsby (archaeologist) and Mohamed Ibrahim (cook). ² See also now the fundamental work of Klemm and Klemm 2013, with the site of Umm Nabardi (Nabari) described on pp. 544-548 (6.7.4).

³ We were unable to visit sites A and C as they are situated over the Egyptian border. Note that A is the site with an inscription naming the 'Chief of Miam Hekanefer' (see below with n. 8).

⁴ The copies of the inscriptions made by the epigraphic team (Vivian Davies and Bert Verrept) have been inked by Will Schenck. Production of a number of the images has been much assisted by Derek Welsby. ⁵ In order to protect the sites, the GPS co-ordinates are not included here.

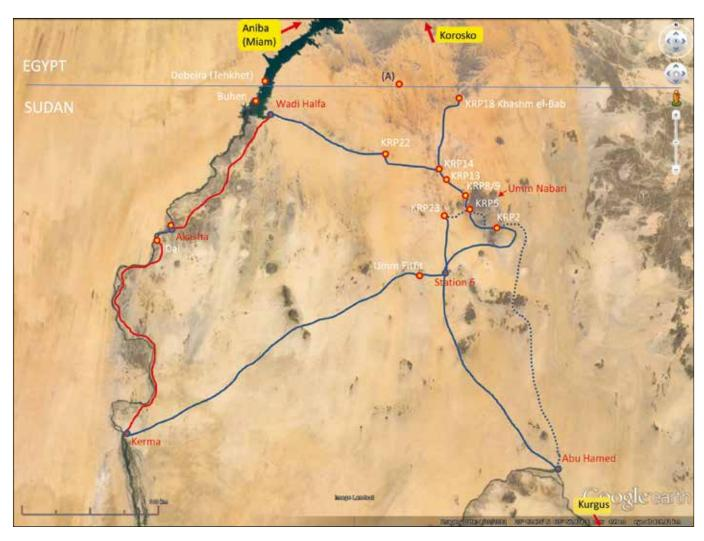


Plate 2. Korosko Road Project, map showing route followed and sites documented.

Eastern Desert

KRP5. Cave (CeRDO site I; Castiglioni and Castiglioni 2003, 48, pls 1-2, colour pl. xxx; 2006, 171; 2007, 32-34, figs 20-22; Roccati 2007, 58). The cave runs east-west downwards straight through the hill measuring about 62m in length, with its western and eastern mouths measuring 7.54m and 5.3m in height respectively (Plate 3). The inscriptions, both of which refer to the same man, are incised in the walls just inside the western entrance. The longer and more complete inscription is located on the south wall less than a metre above the bedrock floor of the cave (Plate 4; Figure 1, upper). It consists of a single horizontal line of hieroglyphs reading right to left, 'Chief of Tehkhet Paits(y)'. Associated, to the left, is a standing male figure possibly meant to represent Paitsy. He is shown wearing a short wig and skirt, his arms raised in worship, probably with reference to the sun. The second inscription is located roughly opposite on the north wall about 2.5m above the floor (Plate 5; Figure 1, lower). It is arranged in two horizontal lines reading right to left, the beginnings of which are eroded. It reads, '[Chief] of Tehkhet




Figure 1. KRP5, inscriptions of Chief of Tehkhet Paitsy.

P[aits]y.'6 These are the earliest certainly dated inscriptions in this gold-mining area.

The Chief of Tehkhet Paitsy, who had two names, 'Djehutyhotep called Paitsy' (the first Egyptian, the second native),

⁶ In addition to the final *y* of the name, the tip of the front wing of the *p3*-bird is preserved. For the full writing of the name Paitsy, see Griffith 1921, 99, pl. xxix, 2; Säve-Söderbergh and Troy 1991, 195-6, fig. 49, C1.





Plate 3. KRP5, cave entrance with Mahmoud Suliman, viewed from west.



Plate 4. KRP5, south side, inscription of Paitsy with figure to the left.

is well known from his tomb at Debeira (ancient Tehkhet) and other monuments. Coming from a family of indigenous Nubian chiefs, he governed his region as part of the colonial administration of the early 18th Dynasty. Several of his other inscriptions associate him closely with Queen Hatshepsut. The presence of his name at Umm Nabari suggests that his duties included oversight of the gold-mining area. He is one of two such chiefs dated to the 18th Dynasty attested in the Nubian Eastern Desert, the other being Hekanefer, the chief



Plate 5. KRP5, north side, inscription of Paitsy.

of Miam (Aniba), who served Tutankhamun's viceroy, Huy, and whose name and title occur in a rock-shelter identified as site A on the maps (Plates 1 and 2).⁸ Eighteenth Dynasty activity in the eastern desert is also attested to by ceramic finds (see Ruffieux and Mahmoud Suliman, below, pp. 44-46)

KRP8. Rock face (CeRDO site H; Castiglioni and Castiglioni 2003, 48-49, pls 3-7; 2006, 174-5; 2007, 28-30, 33, figs 12-15, 19). There are several groups of inscription located on the

eastern face of a long hill. The northernmost consists of two horizontal lines of large hieroglyphs reading from right to left, '(1) General, Deputy of the troop, (2) Mayor Hornakht' (Plate 6; Figure 2). A little distance to its upper left there is another inscription done in the same style (Plate 7), reading, 'General, Deputy of the troop', clearly referring to the same man. Some distance to the south, his name and titles recur in a long horizontal line, done again in exactly the same style, here with an important filiation and place of origin (Plate 8; Figure 3), 'Mayor Hornakht, son of Penniut, Deputy of the troop, of Miam (Aniba)'.9 A second, shorter line placed

immediately underneath is eroded and still under study. Represented below to the right is a large figure of the god Horus in the form of a falcon (Plates 8 and 9), identified in the inscription to the right of its head as a 'Horus of Gold' or

⁷ On the 'princes of Tehkhet', including Djehutyhotep-Paitsy and his family, see Säve-Söderbergh and Troy 1991, 190-211; Davies 2004; 2005, 54, with n. 68; Török 2009, 265-270, 272; Morkot 2013, 945-946; Müller 2013, 51-54, 244-246.

⁸ Castiglioni and Castiglioni 1994, 20; Castiglioni *et al.*1995, 26, 118-122, 180-181, B 34; Damiano-Appia 1999, 513-517, 540, fig. 1, WH-1; Castiglioni and Castiglioni 2004, 20; 2007, 37-8, fig. 26; on Hekanefer in general, see Simpson 1963, passim; Fitzenreiter 2004, 176-7; Török 2009, 271-2; Brown and Darnell 2013, 133-135; Darnell 2013, 828; Morkot 2013, 948-950; Müller 2013, 51-54, 246-247. See now also the 'Chief of Miam Mer' at KRP18, below.

⁹ For the writing of Miam here, cf. the rock-inscription, Jacquet-Gordon 1981, 228-9, fig. 2, pl. 88c. On writings of the toponym in general, see Zibelius 1972, 120-122.



Plate 6. KRP8, north, inscription with titulary and name of Hornakht.

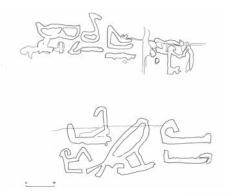


Figure 2. KRP8, titles and name of Hornakht.




Plate 8. KRP8, south, rock-drawings and inscriptions including one of Hornakht.

possibly 'Horus lord of...'; the reading of the rest of the line is yet to be determined. A few metres to the left is another group in three lines (Plate 10; Figure 4), recording members of Hornakht's entourage including his son, '(1) Scribe Mery, son of Mer, (2) Scribe Meri[...](3) Retainer Haty, son of the Deputy of the troop'.

This is very possibly the same Hornakht as the '... Mayor of Miam, Deputy of Wawat, Hornakht, justified, son of Mayor [of] Miam, Penniut', known from a rock inscription at Abu Simbel and other sources of the reign of Ramesses II



Figure 3. KRP8, south, titles and name of Hornakht with filiation.



Plate 7. KRP8, north, titulary of Hornakht.

(Kitchen 1980, 118, III.7 and 125, III.24; Peden 2001, 114-5, n. 342; Mahfouz 2005, 71; Gnirs 2013, 683-684, with n. 184; Müller 2013, 207, nos 3-5). The son, 'Retainer Haty', is attested here for the first time. Hornakht's titles, 'General' and 'Deputy of the troop' may point to a specific military purpose for his presence in the area. 13

It has previously been read tentatively as 'overseer of the Nubians, Ity'.
 See also the 'Mayor Hornakht' depicted in the shrine of the viceroy Setau at Qasr Ibrim (Raedler 2003, 159, fig. 13, and 161).

¹² The title *idnw pdt* is uncommon; see Chevereau 1994, 89-90, 11161; Pamminger 2003, 33 (p. 90).

¹³ Relevant here perhaps is the expedition directed by Ramesses II's viceroy Setau against the land of Irem resulting, among other things, in the capture of the chief of Ikyt (Kitchen 1980, 93, 9-10; 2000, 64; Raedler 2003, 156; Mahfouz 2005, 64; Raedler 2009, 334; Obsomer 2012, 407-408; Müller 2013, 135, 247, no. 8, 291, no. 3, 402, 23.2), a





Plate 9. KRP8, south, figure of Horus and inscription.



Plate 10. KRP8, south, inscription listing members of Hornakht's entourage.




Figure 4. KRP8, south, members of Hornakht's entourage including his son.

KRP9. Cave (CeRDO site G; Castiglioni and Castiglioni 2003, 50, pls 8-9; 2006, 179; 2007, 30, 32-3, figs 17-18). Three separate lines of inscription are located near to the entrance on the northern side of the cave. The first (Figure 5) reads,

toponym for a gold-mining area of the Eastern Desert including the Wadi Allaqi (Zibelius 1972, 95-6; Zibelius-Chen 1994; Kitchen 1999, 214-6; Mahfouz 2005, 62-63 no. 9, B; Török 2009, 17-18, with n. 62).

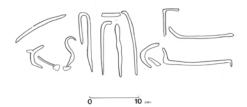


Figure 5. KRP9, Mayor Mesu.

'Mayor Mesu'. The second, to the left a little further inside and done in a different hand (Plate 11; Figure 6), reads, 'High Priest¹⁴ Nebnetjeru'. The third, just above the latter to the left, belongs to a 'scribe', but the rest of the inscription is eroded and unclear. The 'Mayor Mesu' may well be the same as the 'Mayor of Miam Mesu' attested in a secondary inscription at Ellesiya (PM vii, 91; Curto 2010, 90, a5, 103, 233, pl. 21, a.5; Müller 2013, 206, 2.5.2, 1, and 412, 28.6), which is datable to the New Kingdom after the reign of Thutmose III. For the Priest Nebnetjeru, see KRP18 below.



Plate 11. KRP9, inscription including name of Nebnetjeru.

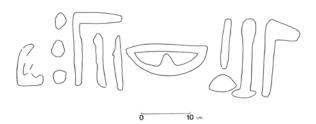


Figure 6. KRP9, High Priest Nebnetjeru.

KRP13. Cave (Previously unrecorded). Located on the cave's northern side, not far above the floor, is a single, short line of hieroglyphs (Figure 7), reading from right to left: 'Scribe Nyny'. This scribe, or at least his name in this form, is not otherwise attested in this area or in the Wadi Allaqi. ¹⁵ He can be dated in all probability to the New Kingdom.

¹⁴ Reading hm-ntr tp(y), the tp-sign (D1) rendered in rather perfunctory fashion, as it is in the title of the same man in KRP18.

 ¹⁵ Cf. perhaps the 'scribe Nana' at Sahabu (Hintze and Reineke 1989, 168, no. 551, pl. 233; Müller 2013, 275, no. 41, 452, 42.31).

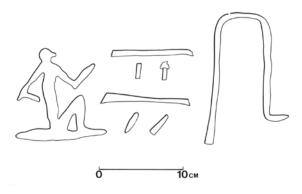


Figure 7. KRP13, Scribe Nyny.

KRP14. Cave (CeRDO site F; Castiglioni and Castiglioni 2006, 170, 176; 2007, 21, fig. 4; Roccati 2007, 57-58). A boulder at the entrance bears a remarkable inscription in sunk relief (Plate 12; Figure 8), consisting of large and well-formed



Plate 12. KRP14, inscription including indigenous name.

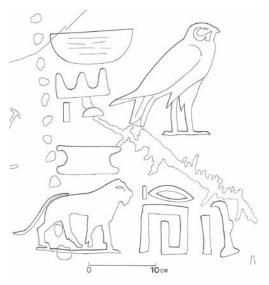


Figure 8. KRP14, main inscription.

hieroglyphs, including a fine Horus-bird and a lion, the group carefully disposed so as to avoid a fault in the stone-surface, which runs diagonally downwards from left to right at this point. The inscription partly covers earlier decoration formed of animal-drawings and indeterminate motifs. To its left is a group of doodles, crudely incised, which appear to reproduce some of its hieroglyphs.

The inscription is arranged in three lines, reading from right to left and from bottom to top. The reading of the bottom line, which should contain a name, is problematic. The whole has been translated as 'le scribe Ra-hen, aimé de Horus, maître du Pays étranger', with the first sign at the bottom evidently understood as sš, 'scribe' and the horizontal line under the lion as an n. However, as the photograph and copy show (Plate 12; Figure 8), the line beneath the lion is part of the lion-hieroglyph, representing the ground-line on which the lion walks, while the first hieroglyph is a tr-sign followed

by a stroke. The name here is not Egyptian but is surely indigenous, ¹⁶ probably that of a Nubian ruler (a king of Kush of the *Kerma Classique* period?), with the lion, an embodiment of the ruler, ¹⁷ serving as semantic determinative, and the inscription reading literally 'Tr-r-h, the lion, beloved¹⁸ of Horus, lord of desert lands'. The form of the name recalls that of the 'ruler of Kush Teri-ah/Teri-ahi' (possibly an ancestor?) included as an enemy of Egypt in execration texts of the mid-12th Dynasty from Mirgissa (Figure 9; Koenig 1990, 103, A1, 104, b, 118-119, line 1, 120-121, line 1, 124-125, line 1; el-Sayed 2011, 294, L 400).

If this interpretation is correct, the inscription – almost certainly then the creation of an Egyptian (or Egyptian-trained) artist in the service of Kush – represents a statement of ownership, cultural and territorial, ¹⁹ which is unique in content but consistent with what we know of the developing wealth,

¹⁶ I am grateful to Claude Rilly, Karola Zibelius-Chen and Rafed el-Sayed (pers. comms) for their helpful comments on the interpretation of the name proposed here.

¹⁷ For the image of a lion as king, see the lions representing Thutmose I and III at Kurgus, both identified by name (Davies 2001, 51-52, figs 6-7, pl. xxxii; 2003, 28, fig. 9), and for lion-figures from royal contexts in Kerma, see Bonnet (ed.) 1990, 209, no. 251, 216, no. 272; Wildung 1997, 100–101. For the likely iconographic connection, see now Manzo 2014, 1149. On the king-lion identity in later Kushite iconography and writing, see Onasch 1993, 236-237; Roccati 2006; Zibelius-Chen 2011, 276-278. Cf. also perhaps in this context the 'figure of a large feline' at Miseeda (Osman and Edwards 2012, 328-329, fig. 8.21.21, MAS029d). ¹⁸ The *mr*-sign, N36, is used here rather than the more usual V6 (hoe), as it better fits the space.

¹⁹ In a reversal of role, the Egyptian god, Horus, lord of desert lands (often attested in mining regions; cf. Leitz 2002, 710-711; Régen and Soukiassian 2008, 15-16, 19, 52, 56-57), is here appropriated to act as guarantor; cf. in contrast the Egyptian 'border' stela of the Middle Kingdom/Second Intermediate Period from Argin (SNM 14221; Wildung 1997, 84-85, no. 92; Berengeur 2003; Roccati 2007, 57-58, fig. 4; Knoblauch 2012, 90, fig. 2, and 93).



YPORIDE BROKE

Figure 9. Ruler of Kush Teri-ahi, from an execration text (after Koenig 1990).

power and ambition of the Kushite state (Edwards 2004, 90-97; Davies 2005, 49-50; Fitzenreiter 2012; Török 2009, 108-110; Valbelle 2014, 106-7; von Pilgrim, forth.). That the latter had some hegemony over the southern Eastern Desert is further suggested by the absence from the region of inscriptions left by Egyptian officials pre-dating the 18th Dynasty.²⁰

KRP18. Khashm el-Bab (CeRDO site B; Castiglioni and Castiglioni 1994, 20; Castiglioni *et al.* 1995, 112-114; Damiano-Appia 1999, 522-534, 541, fig. 2; Andrassy 2002, 10-13; Castiglioni and Castiglioni 2006, 172; 2007, 26-28, fig. 11; Roccati 2007, 58; Castiglioni *et al.* 2010, 267-8, fig. 18). This rock-face (see Front Cover) has the greatest single con-

centration of Egyptian inscriptions, comprising names and titles, in the Sudanese Eastern Desert, no doubt reflecting its position at a point where various desert routes come together as they pass through the hills. The main decorated area, at the right end (Plate 13), measures about 1.4m in height and 2.9m in width. It once extended further to the left but the surface here is now lost. A single inscription, located well above head height, occurs at the far left end of the rock-face. Many of the inscriptions are written in hieroglyphs, some a little clumsily done. Others are rendered in hieratic or in a mixed, lapidary script.21 Most are arranged

in horizontal lines. They are listed briefly below,²² in some cases with provisional translation as problems of reading and interpretation remain, as do those of dating. All are New Kingdom. The few that can be dated more closely with any certainty are of the Ramesside period, though others may be earlier.²³

Right side, from top (Plates 13 and 14): 'Man of counting (?) Pashed'; 'Ramose'; 'High Priest Nebnetjeru' (deliberately hacked out but traces visible).

Centre, from top (Plates 13 and 15): 'Scribe Amenaa', 'Scribe of counting of gold Djehutyhotep', 'Leader of retainers, Huy (?)', 'Scribe Nebnetjeru' (three times), 'Scribe of counting of gold Meryure', 'Retainer Nebamun'; and a group of three lines in hieratic (Plate 15): '(1) Scribe Amenaa, son of Paser, (2) Man of counting (?) Pa-en-Mia(m), (son of) Panakht (?), (3) Man of counting (?) Kheper, son of Ankhti (?)'. Two of the prominent central inscriptions (Plate 13, centre left), both reading 'Mayor, Scribe Desnefer', are very likely not ancient.²⁴

Left, bottom (Plate 13; Figure 10): 'May'(?); 'Retainer Nakht'; 'Scribe of the district [name lost]'; and group of three lines in mixed script: '(1) Chief of Mia(m) Mer, Retainer Mer, (2) Man of counting (?) Panehsy, (3) son of Paser'.

Left, far end (Figure 11): 'High Priest Nebnetjeru' (part of title missing owing to natural loss of surface).

The High Priest Nebnetjeru, whose name and title



Plate 13. KRP18, main decorated area.



Plate 14. KRP18, main area, right, Man of counting(?) Pashed.

²⁰ On Kerma/Kushite interest and presence in the gold-bearing areas, see Bonnet 2007; Castiglioni *et al.* 2010; and Manzo 2012, 81-82, discussing 'the occurrence of Kerma elements in some assemblages from the Eastern Desert ...the first direct archaeological evidence from that region of a Kerma/Kush interest in entering into the Eastern Desert'. Note that, during our survey, sherds of the Kerma tradition were identified by Philippe Ruffieux at KRP8.

²¹ Cf. Darnell 2013, 808.

²² Not all are illustrated in detail here owing to limitations on space.

²³ I am grateful to Dr Robert Demarée for his view (pers. comm.) on the hieratic inscriptions. He dates them to the 'late 18th or early 19th Dynasty, not later'.

²⁴ They are copied in large part from a group of hieroglyphs at Khor el-Mediq, which includes an inscription of a 'Scribe Des' (Lopez 1966, 20, no. 12, pl. viii, 2).




Figure 10. KRP18, Chief of Miam Mer and others.

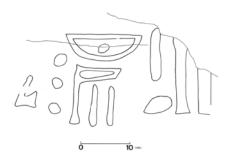


Figure 11. KRP18, High Priest Nebnetjeru.



Plate 15. KRP18, main area, centre, detail.

occur twice at Khashm el-Bab (in one case hacked out), has been encountered already, further south, in KRP9.²⁵ He may well be the same man as the 'Scribe Nebnetjeru', who is attested three times on the main face here, the priestly title perhaps representing a career-progression; the inscriptions are close palaeographically. The latter may, in turn, be equated with the 'Scribe Nebnetjeru' known from numerous rock-inscriptions in the gold-mining regions of the Wadi Allaqi and other sites, where he is often further identified

as the 'son of Hori, of Baki (Quban)' and

a relatively close successor. Notable among the other titles is s n hsb, lit. 'Man of (or 'for') counting (?)', if the sign writing the last word has been understood correctly. The title's meaning, whether it refers to gold-counting or some other function, remains to be clarified.²⁹ It occurs several times at the Khashm el-Bab but seems to be unattested in the Wadi Allaqi or elsewhere.

KRP23. Cave (CeRDO Site L). Near to the entrance on the right side of the cave, about 1m above the floor, is a single line of hieroglyphs (Plate 16) reading 'Priest Herunefer'.

KRP22. Rock face (CeRDO site E; Castiglioni and Castiglioni 2007, 19-20, fig. 3; Roccati 2007, 58). There are two lines of hieroglyphs located several metres apart, well above headheight, both referring to Herunefer. The easternmost (Plate 17) reads, '(Gift that) the king gives and Horus of Buhen, priest Herunefer'. The other line (Plate 18) reads 'Priest of Horus Herunefer, son of [Ho]remheb'. An animal drawing has been partly superimposed on the father's name and title with consequent loss to some of the signs but the reading seems assured.

KRP2. Wadi Murrat/Murrat Wells (CeRDO site M; Castiglioni *et al.* 1995, 117-8; Damiano-Appia 1999, 518-591, 540, fig. 1, BM-A/1, BM-A/2, BM-B, BM-C; Andrassy 2002,

can be dated by association to the reign of Ramesses II (Černý 1947, 53- 57, nos 11, 20, 21, 28; Piotrovsky 1983, 67, nos 2 and 7; 68, no. 22; 70, no. 47; 71, no. 52; 74, no. 104; 75, no. 116; Kitchen 1980, 121, III.12; Peden 2001, 117, n. 363; Hikade 2001, 239-240, nos 228-231; Roccati 2007, 58; Espińel 2012, 101). The 'Chief of Miam Mer' is to be added to the list of known chiefs of the Aniba/ Toshka region, of which three others, all 18th Dynasty, are attested. These are Amenhotep, Rahotep, and the alreadymentioned Hekanefer (see KRP5 above with n. 8), of whom Mer may have been successor. Notable among the other titles

²⁶ For the gold-production sites in the Wadi Allaqi region, see Klemm and Klemm 2013, 294-339.

²⁷ Minault-Gout 2011-2012, 190, no. 2, 196-198.

²⁸ Simpson 1963, 25, fig. 20, 26-27; Müller 2013, 53, 246, no. 6. Note that Rahotep is also attested in a rock-inscription in the Wadi Barramiya in Egypt; see Rothe *et al.* 2008, 118, BR08; Brown and Darnell 2013, 132-133, where the inscription has been misunderstood. It actually reads, *wr R^c-htpw n Mi^c(m)*, 'Chief Rahotep of Miam'. The group read previously as *r* with *d* below is the hieratic *htp*-sign with *t* below.

²⁹ It is tempting to see a connection between *s n hsb* and the term *hsb*, 'enlistee', the designation for a project-worker often recruited from local sources and assigned to mining and other expeditions (Berlev 1965, 266-268; Quirke 1990, 169-171; Moreno García 1998, 81, n. 36; Collier and Quirke 2002, 193; Allam 2004, 144, n. 151; Eyre 2010, 134; Pantalacci 2010, 150, b; Menu 2010, 173-177; Kóthay 2013, 491, 494-496, 503, 518).

²⁵ See n. 14 above.





Plate 16. KRP23, inscription of Herunefer.



Plate 17. KRP22, inscription of Herunfer invoking Horus lord of Buhen.



Plate 18. KRP22, inscription of Herunefer with filiation.

8-9; Castiglioni 2007, 22-3, fig. 6; Espińel 2012, 101-102; Klemm and Klemm 2013, 544 (6.7.3)). There are two main groups of hieroglyphic inscriptions (for the general loca-

tion see Back Cover, upper). The first group is located on a protruding rock face, in a wooded area, at the base of a hill, near to a dried-up well within the *wadi* (Plate 19; Figure 12). The top line consists of a figure of the god Horus before an altar surmounted by a lotus flower, the stem now gone; the hieroglyphs behind the figure to the left read, 'Made by the priest Herunefer'. The bottom line reads, 'Priest of Horus Herunefer'. On the side of the same rock, close to the



Plate 19. KRP2, inscriptions of Herunefer with figure of Horus before altar.



Figure 12. KRP2, Herunefer and Horus.

inscriptions, is a figure of Horus, standing facing outwards, as if having emerged from the hill, holding a sceptre in the front hand and what is probably meant to be an *ankh* in the rear hand (Plate 20; Figure 13).³¹ The other main inscription is located on a prominent rock further up on the side of the same hill (Plate 21). It reads, 'Priest of Horus Herunefer'.

³⁰ On such signatures, see Brown and Darnell 2013, 135.

³¹ Cf. Piotrovsky 1983, 180 (figure of Horus in Wadi Allaqi). It is unclear whether in our case a sun-disk or some other motif surmounts the head, as Damiano-Appia 1999, 540, fig. 1, BM-B.



Plate 20. KRP2, figure of Horus.






Plate 21. KRP2, inscription of Herunefer.

These are currently the southernmost known Egyptian inscriptions in the Eastern Desert.

The three sets of inscription located at widely separated stations (KRP23, 22, 2) allow us broadly to track Herunefer's route from Buhen (his home town) to Murrat Wells deep in the gold-bearing region (Plate 22), a journey of at least 170km

(Castiglioni and Castiglioni 2007, 57).³² The destination, an important source of water in this otherwise arid area, was a place also of ritual import, as signalled by Herunefer's shrine-like tableau and the huge quantities of native rock-drawings on the *wadi* sides, many very finely done.

Herunefer's close connection with the temple and town of Buhen (in whose economic interests he no doubt undertook the journey) is indicated by the invocation in KPR22 to 'Horus of Buhen' and is confirmed by another rock-inscription, done in his distinctive style, from Tomas (Leclant 1963, 21-22, pl. vi, fig. 11; 1965, 9, fig. 1), which reads, 'Herunefer of Buhen'. '33 The latter inscription is placed directly underneath, and is exactly aligned with, an inscription of Setau, the viceroy of Ramesses II, which may well be an indicator of its date. The name of Herunefer's father recorded in one of the inscriptions at KRP22 is new and useful in that it may lead to further connections in due course. '34

Batn el-Hajar

Two sites in the Batn el-Hajar, namely Akasha West and Dal, were visited, where inscriptions long thought to have been submerged following completion of the Aswan High Dam were found to be well above water.

Akasha: At Akasha we located on the west bank the important group of rock-inscriptions, among them an inscription of Year 2 of Thutmose I, to which attention has recently been drawn (Edwards and Mills 2013, 14-15, pl. 13; Davies 2013).35 Our new photograph and copy of the inscription are shown in Plate 23 and Figure 14. Consisting of nine lines, arranged horizontally (1-5) and vertically (6-9), it can now be translated in full, '(1) Year 2 under the Majesty of the King of (Upper and) Lower Egypt, lord of the two lands, (2-3) Aakheperkare, may he live eternally. His Majesty sailed southwards to overthrow vile Kush, (4) when the King's eldest son, General Amenmose, (5) landed at this place, (and) (6) when scribe (7) of the army, Ahmose (8-9) counted the boats which were emerging (from the cataract) at this place'. Marking the progress of the invading Egyptian fleet through the Akasha Cataract, the inscription parallels another located downstream at the Tanjur Cataract (Hintze and Reineke 1989, 171-172, no. 561, pl. 238), which features the same military

³² The journey, if direct, might have taken perhaps six days or so by donkey-caravan, assuming an average daily travel rate of a loaded pack donkey of around 25-30km (Hendrickx *et al.* 2013, 365-6; Köpp 2013, 109-110, 127). On the use and suitability of the donkey for desert travel, see Förster *et al.* 2013.

³³ For another possible example of a rock-inscription made by our Herunefer (though with the additional title 'mayor'), see Hintze and Reineke 1989, 34-5, no. 57, pl. 27 (where the inscription immediately below is surely not connected). It is located at Abd el-Qadir, not far south of Buhen.

³⁴ Cf, for example, Žába 1974, 138-9, no. 106, fig. 210, for a 'scribe Herunefer, son of Horemheb'.

³⁵ I am grateful to David Edwards for the initial suggestion that the inscription might still be accessible and for his assistance in determining its location.



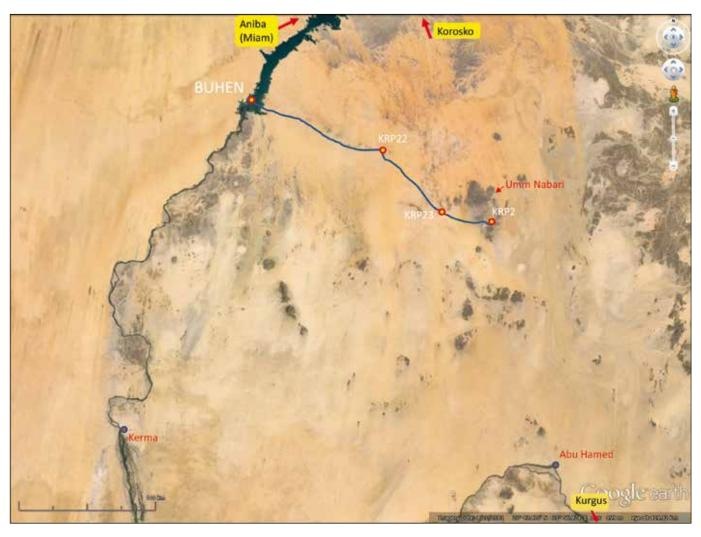


Plate 22. Possible route of Herunefer's journey from Buhen to Umm Nabari.



Plate 23. Akasha West; inscription of Year 2 of Thutmose I.

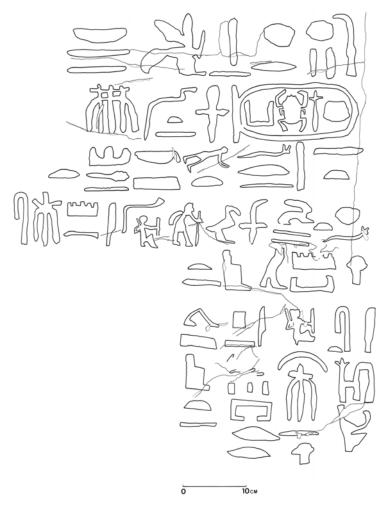


Figure 14. Akasha West, Inscription of Thutmose I.

scribe, his counting-brief suggesting that the boats were numerous and that there were concerns over their safety as they passed through the cataracts. The mention of the crown-prince Amenmose is new and important. Supplementing the evidence from the Hagr el-Merwa at Kurgus (Davies 2001, 50, fig. 5, and 53; 2003, 27, fig. 7, and 32), it confirms that Amenmose participated in the campaign and indicates that as 'General' (*imy-r mš*') he was probably the field-commander, as was appropriate for a crown-prince.³⁶

Dal: Our brief investigation at Dal was confined to the east bank, where we encountered a large number of rock-inscriptions. Not all of them are fully documented or understood in the published surveys of the area (Vila 1975, 26-27, figs 12-17; Hintze and Reineke 1989, 181-183, pls 260-264). For example, to be added to the prosopographical corpus is the inscription (Plate 24, with scale; Vila 1975, 27, fig. 14, 28, no. 4; Hintze and Reineke 1989, 181, no. 602, pl. 261) reading 'King's son Usersatet, (my) lord', the name deliberately damaged as is often the case with this viceroy (reign of Amenhotep II).³⁷ The inscription is repeated further down on the same rock-

face (Plate 24, bottom right; Vila 1975, 27, fig. 16; Müller 2013, 449, 42.4), there partially retrograde in arrangement and wholly intact.³⁸ Also to be noted is the inscription, in a nearby wadi, of Amenemnekhu (a viceroy during the coregency of Thutmose III and Hatshepsut), 39 sections of which are misrepresented in the published copy (Hintze and Reineke 1989, 182-3, no. 609, pl. 264; cf. Müller 2013, 105, no. 4, 169, A 10, 449, 42.5). The 'Deputy of Amenemnekhu, Hori', as recorded in the copy, does not exist. The inscription is incomplete owing to erosion but what remains (Plate 25) reads as follows: '(x+1) King['s son] [rest missing] (x+2) [all missing] (x+3) warrior ($kf^{\epsilon}w$) Amenemnekhu, [who follows his lord upon] (x+2) his footsteps in southern and northern foreign lands, on water and on land, in every place ($m \, st \, nbt$). (x+3) Praised one of his lord, Scribe Amenhotep'.40

Summary

Building on the pioneering work of CeRDO in the Eastern Desert, the Korosko Road project has made considerable progress in documenting and understanding the inscriptions and their context. The corpus – over 40 individual inscriptions from nine different sites – comprises an important *in-situ* record of personnel involved in the Umm Nabari gold-working industry (several of whom are known from elsewhere) and of their movements around the area, adding significantly to the data recorded previously from the Wadi Allaqi and other such regions. It includes not only routine administrative staff but also senior officials from important Nilotic centres



Plate 24. Dal East, rock-drawings and inscriptions.

³⁶ Elsewhere (Sethe 1930, 91, 12) Amenmose has the title *imy-r mš^c wr*, 'Generalissimo' (see Gnirs 2013, 642-643; Spalinger 2013, 395, 401).

³⁷ See Davies 2009, 27-28.

³⁸ The unfamiliar order of the signs might have been the reason that the name here escaped damage.

³⁹ See Davies 2008.

⁴⁰ The traces of the title and name in the last line are faint but clear on close *in-situ* inspection. The title is formed of the *sš*-sign followed by a seated man determinative. Amenhotep, the scribe of Amenemnekhu, is known from two other rock-inscriptions located downstream at Shalfak and Abu Sir respectively; see Hintze and Reineke 1989, 90, no. 365, pl. 122, and 38, no. 64, pl. 30.





Plate 25. Dal East, inscription of viceroy Amenemnekhu.

in Lower Nubia (Wawat), namely Buhen, Debeira, Aniba and probably Quban, from which the expeditions were sourced. One of these expeditions, dating from the Ramesside period, may have had a military function beyond a purely protective role, but there is no direct inscriptional evidence for the earlier (often postulated) military use of the desert route from Korosko to the Abu Hamed bend and Kurgus (the Thutmose I invasion of Kush was by river, as is now further confirmed by the Akasha West text). The inscriptions all date to the New Kingdom except for one, of exceptional quality, which includes an indigenous name, arguably that of a king of Kerma, dating from a period when the Eastern Desert was probably Kushite territory. More generally, the data as a whole, including the ceramic evidence, confirm the results of other desert research, especially that carried out recently in the Western Desert (Förster 2007; 2013; Hendrickx et al. 2013), that, notwithstanding the obvious difficulties and danger, the Egyptians were well practised at desert travel and occupation, having long had the capacity and knowledge to cover great distances when necessary.

Outside the desert, the brief visit to the Batn el-Hajar produced an unexpected bonus in the form of sites with rock-inscriptions, including royal and viceregal records, widely believed to have been under water but actually still accessible. The situation presents research opportunities which we hope to exploit further in the near future.

Bibliography

Allam, S. 2004. 'Une classe ouvrière: les meril', in B. Menu (ed.), La dépendance rurale dans l'Antiquité egyptienne et proche-orientale. Bibliothèque d'Étude 140. Cairo, 123-155.

Anderson, J. R. and D. A. Welsby (eds) 2014. The Fourth Cataract and Beyond. Proceedings of the 12th International Conference for Nubian Studies. Leuven; Paris; Walpole, MA. Andrassy, P. 2002. 'Zu einigen neuen expedition inschriften aus der nubischen Ostwüste', *Göttinger Miszellen* 186, 7-16.

Berengeur, F. 2003. 'Estela', in Fundación "la Caixa" (ed.), *Nubia: Los reinos del Nilo en Sudán.* Barcelona, 187, no. 105.

Berlev, O. 1965. 'Review of W. K. Simpson, Papyrus Reisner I', *Bibliotheca Orientalis* 22, 263-268.

Bonnet, C. 2007. 'Kerma et l'exploitation des mines d'or', *Bulletin de la Société Française d'Égyptologie* 169-170, 59-61.

Bonnet, C. (ed.) 1990. Kerma, royaume de Nubie. L'antiquite africaine au temps des pharaons. Geneva.

Brown, M. and J. C. Darnell 2013. 'Review of *Pharaonic Inscriptions from the Southern Eastern Desert of Egypt* by R. D. Rothe, W. K. Miller and G. Rapp. *Journal of Near Eastern Studies* 72, 125-137

Castiglioni, A. and A. Castiglioni 1994. 'Discovering Berenice Panchrysos', *Egyptian Archaeology* 4, 19-22.

Castiglioni, A. and A. Castiglioni 2003. 'Pharaonic Inscriptions along the Eastern Desert Routes in Sudan', *Sudan & Nubia* 7, 47-51.

Castiglioni, A. and A. Castiglioni 2006. Nubia, Magica Terra Millenaria. Firenze.

Castiglioni, A. and A. Castiglioni 2007. 'Les pistes millénaires du désert oriental de Nubie', Bulletin de la Société Française d'Égyptologie, 169-170, 17-49.

Castiglioni, A., A. Castiglioni and J. Vercoutter 1995. L'Eldorado dei Faraoni. Novara.

Castiglioni, A., A. Castiglioni and C. Bonnet 2010. 'The gold mines of the Kingdom of Kerma', in W. Godlewski and A. Łajtar (eds), Between the Cataracts. Proceedings of the 11th Conference for Nubian Studies. Vol. 2. Warsaw, 263-70.

Černý, J. 1947. 'Graffiti at the Wādi El-'Allāķi', Journal of Egyptian Archaeology 33, 52-57.

Chevereau, P.-M. 1994. Prosopographie des cadres militaires égyptiens du Nouvel Empire. Paris.

Collier, M. and S. Quirke (eds) 2002. *The UCL Lahun Papyri: Letters*. BAR International Series 1083. Oxford.

Curto, S. 2010. Lo Speos di Ellesija. Un Tempio della Nubia salvato dale Acque del Lago Nasser. Turin.

Damiano-Appia, M. 1999. 'Inscriptions along the Tracks from Kubban, Buhen and Kumma to "Berenice Panchrysos" and to the South', in S. Wenig (ed.), Studien zum antiken Sudan. Akten der 7. Internationalen Tagung für meroitistische Forschungen von 14. bis 19. September 1992 in Gosen/bei Berlin. Meroitica 15. Wiesbaden, 511-542.

Darnell, J. C. 2013. 'A bureaucratic challenge? Archaeology and administration in a desert environment (Second millennium B.C.E.)', in Moreno García (ed.), 787-830.

Davies, (W.) V. 2001. 'Kurgus 2000: The Egyptian Inscriptions', Sudan & Nubia 5, 46-58.

Davies, W. V. 2003. 'La frontière méridionale de l'Empire: Les Égyptiens à Kurgus', Bulletin de la Société Française d'Égyptologie 157, 23-37.

Davies, W. V. 2004. 'Statuette of Amenemhat', 'Stela of Amenemhat', in D. A. Welsby and J. R. Anderson (eds), Sudan, Ancient Treasures: An exhibition of recent discoveries from the Sudan National Museum. London, 104-105, nos 77-78.

Davies, W. V. 2005. 'Egypt and Nubia. Conflict with the Kingdom of Kush', in C. R. Roehrig with R. Dreyfus and C. A. Keller (eds), Hatshepsut from Queen to Pharaoh. New York, 49-56.

Davies, W. V. 2008. 'Tombos and the Viceroy Inebny/Amenemnekhu',

- Sudan & Nubia 12, 25-33.
- Davies, W. V. 2009. "The British Museum epigraphic survey at Tombos: the stela of Usersatet and Hekaemsasen", *Sudan & Nubia* 13, 21-29.
- Davies, W. V. 2013. 'A Note on the Akasha Rock-Inscriptions [21-S-29]', Sudan & Nubia 17, 17.
- Edwards, D. N. 2004. The Nubian Past. An Archaeology of the Sudan. London; New York.
- Edwards, D. N. and A. J. Mills 2013. "Pharaonic" Sites in the Batn el-Hajar—"the Archaeological Survey of Sudanese Nubia" Revisited', Sudan & Nubia 17, 8-17.
- Espińel, A. D. 2012. 'Gods in the Red Land: Development of Cults and Religious Activities in the Eastern Desert', in H. Barnard and K. Duistermaat (eds), The History of the Peoples of the Eastern Desert. University of California, Colsten Institute of Archaeology, monograph 73. Los Angeles, 91-102.
- Eyre, C. J. 2010. 'Who Built the Great Temples of Egypt?', in Menu (ed.), 117-138.
- Fitzenreiter, M. 2004. Identität als Bekenntnis und Anspruch Notizien zum Grab des Pennut (Teil IV)', Der antike Sudan: Mitteilungen der Sudanarchäologischen Gesellschaft zu Berlin e.V. 15, 169-193.
- Fitzenreiter, M. 2012. 'Ein Siegelstempel aus Elephantine', Mitteilungen des Deutschen Archäologischen Instituts Abteilung Kairo 68, 43-54.
- Förster, F. 2007. 'With donkeys, jars and water bags into the Libyan Desert: the Abu Ballas trail in the late Old Kingdom/First Intermediate Period', *British Museum Studies in Ancient Egypt and Sudan* 7, 1-36. http://www.britishmuseum.org/research/publications/.../bmsaes/.../foerster.aspx
- Förster, F. 2013. 'Beyond Dakhla: The Abu Ballas Trail in the Libyan Desert (SW Egypt)', in Förster and Riemer (eds), 297-337.
- Förster, F. and H. Riemer (eds) 2013. Desert Road Archaeology in Ancient Egypt and Beyond. Africa Praehistorica 27. Köln.
- Förster, F., H. Riemer and M. Mahir 2013. 'Donkeys to El-Fasher or how the present informs the past', in Förster and Riemer (eds), 193-218.
- Gnirs, A. M. 2013. 'The Military and the State in the New Kingdom', in Moreno García (ed.), 639-717.
- Hannig, R. 2006. Grosses Handwörterbuch Ägyptisch-Deutsch (2800-950 v. Chr.). Marburger Edition. Mainz.
- Hendrickx, S., F. Förster and M. Eyckerman 2013. "The Pharaonic pottery of the Abu Ballas Trail: "Filling stations" along a desert highway in southwestern Egypt', in F. Förster and H. Riemer (eds), 339-379.
- Hikade, T. 2001. Das Expeditionswesen im ägyptischen Neuen Reich. Ein Beitrag zu Rohstoffversorgung und Aussenhandel. SAGA 21. Heidelberg.
- Hintze, F. and W. F. Reineke 1989. Felsinschriften aus dem sudanesischen Nubien. Publikation der Nubien-expedition 1961-1963, Band 1. Berlin.
- Jacquet-Gordon, H. 1981. 'Graffiti from the Region of Gerf Hussein', Mitteilungen des Deutschen Archäologischen Instituts Abteilung Kairo 37, 228-229
- Kitchen, K. A. 1980. Ramesside Inscriptions Historical and Biographical, III. Oxford.
- Kitchen, K. A. 1999. Ramesside Inscriptions, Translated and Annotated. Notes and Comments II, Ramesses II, Royal Inscriptions. Oxford.
- Kitchen, K. A. 2000. Ramesside Inscriptions, Translated and Annotated. Translations. III, Ramesses II, his Contemporaries. Oxford.
- Klemm, R. and D. Klemm 2013. Gold and Gold Mining in Ancient Egypt and Nubia. Geoarchaeology of the Ancient Gold Mining Sites in the Egyptian and Sudanese Eastern Deserts. Berlin; Heidelberg.
- Knoblauch, C. 2012. 'The Ruler of Kush (Kerma) at Buhen during the Second Intermediate Period: A Reinterpretation of Buhen Stela 691 and related Objects', in C. M. Knoblauch and J. C. Gill (eds), Egyptology in Australia and New Zealand 2009. Proceedings of the Conference held in Melbourne, September 4th-6th. BAR International Series 2355. Oxford.

- Koenig, Y. 1990. 'Les textes d'envoûtement de Mirgissa', Revue d'Égyptologie 41, 101-125.
- Köpp, H. 2013. 'Desert travel and transport in ancient Egypt. An overview based on epigraphic, pictorial and archaeological evidence', in Förster and Riemer (eds), 107-132.
- Kóthay, K. A. 2013. 'Categorisation, Classification, and Social Reality: Administrative Control and Interaction with the Population', in Moreno García (ed.), 479-520.
- Leclant, J. 1963. 'Rapport préliminaire sur la mission de l'université de Strasbourg à Tomâs (1961)', in Service des Antiquites de l'Egypte, Campagne international de l'UNESCO pour la sauvegarde des monuments de la Nubie, Fouilles en Nubie (1959-1961). Cairo, 17-25.
- Leclant, J. 1965. 'Recherches archéologiques à Tomas en 1961 and 1964', Bulletin de la Société Française d'Égyptologie 42, 6-14.
- Leitz, C. (ed.) 2002. Lexicon der ägyptischen Götter und Götterbezeichnungen, III. Orientalia Lovaniensia Analecta 112, Leuven; Paris; Dudley, MA.
- Lopez, J. 1966. Las Inscripciones rupestres faraonicas entre Korosko y Kasr Ibrim (Orilla oriental del Nilo). Madrid.
- Mahfouz, El-S. 2005. 'Les directeurs des désert aurifères d'Amon', Revue d'Égyptologie 56, 55-78.
- Manzo, A. 2012. 'From the sea to the deserts and back: New research in Eastern Sudan', British Museum Studies in Ancient Egypt and Sudan 18, 75-106.
 - http://www.britishmuseum.org/research/publications/online_journals/bmsaes/issue_18/manzo.aspx
- Manzo, A. 2014. 'Beyond the Fourth Cataract. Perspectives for Research in Eastern Sudan', in Anderson and Welsby (eds), 1149-1157.
- Menu, B. 2010. 'Quelques aspects du recrutement des travailleurs dans l'Égypte du deuxième millénaire av. J.-C.', in Menu (ed.), 171-183.
- Menu, B. (ed.) 2010. L'organisation du travail en Égypte ancienne et en Mésopotamie. Colloque Aidea –Nice 4-5 octobre 2004. Bibliothèque d'Étude 151. Cairo.
- Minault-Gout, A. 2011-2012. 'La figurine funéraire Saï inv. S. 964 (SNM 23424) et un groupe de quatre chaouabtis de la XVIII^e dynastie de même type', Cahiers de recherches de l'Institut de Papyrologie et d'Égyptologie de Lille 29, 189-200.
- Moreno García , J. C. 1998. 'La population *mrt*: une approche du problème de la servitude dans l'Egypte du III^e millénaire (I)', *Journal of Egyptian Archaeology* 84, 71-83.
- Moreno García, J. C. (ed.) 2013. Ancient Egyptian Administration. HdO 104. Leiden; Boston.
- Morkot, R. 2013. 'From conquered to conqueror: the organization of Nubia in the New Kingdom and the Kushite administration of Egypt', in Moreno García (ed.), 911-963.
- Obsomer, C. 2012. Ramsès II. Paris.
- Onasch, C. 1993. 'Die religiöse Bedeutung des Tempels', in F. Hintze et al., Musawwarat Es Sufra Band I,1. Der Löwentempel. Textband. Berlin, 228-267.
- Osman, A. and D. N. Edwards 2012. *The Archaeology of a Nubian Frontier.* Survey on the Nile Third Cataract, Sudan. Leicester.
- Pamminger, P. 2003. 'Contributions à la prosopographie militaire du Nouvel Empire II', *Bibliotheca Orientalis* 60, 25-40.
- Pantalacci, L. 2010. 'Organisation et contrôle du travail dans la province oasite à la fin de l'Ancien Empire. Le cas des grands chantiers de construction à Balat', in Menu (ed.), 139-153.
- Peden, A. J. 2001. The Graffiti of Pharaonic Egypt. Scope and Roles of Informal Writings (c. 3100-332 B.C.). Leiden; Boston; Köln.
- Piotrovsky, B. B. 1983. Wadi Allaki, the road to the gold of Nubia (in Russian). Moscow.
- Quirke, S. 1990. The Administration of Egypt in the Late Middle Kingdom. The Hieratic Documents. New Malden.
- Raedler, C. 2003. 'Zur Reprasentation und Verwirklichung pharaonischer Macht in Nubien: Der Vizekönig Setau', in R. Gundlach and U. Rössler-Kohler (eds), Das Königtum der Ramessidenzeit. Voraussetzungen



- Verwirklichung - Vermächtnis. ÄUAT, 36, 3. Wiesbaden, 129-173.

Raedler, C. 2009. 'Zur Prosopographie von altägyptischen Militärangehorigen" in R. Gundlach and C. Vogel (eds), Militärgeschichte des pharaonischen Ägypten. Altägypten und seine Nachbarkulturen im Spiegel aktueller Forschung. KRiG 34. Paderborn; München; Wien; Zürich, 309-343.

Régen, I. and G. Soukiassian 2008. Gebel el-Zeit II. Le matériel inscrit. Moyen Empire-Nouvel Empire. Fouilles de l'IFAO 57. Cairo.

Roccati, A. 2006. 'Hic sunt leones', in A. Castiglioni and A. Castiglioni, Nubia, Magica Terra Millenaria. Firenze, 210-213.

Roccati, A. 2007. 'Arpenter le désert autrefois et aujourd'hui', Bulletin de la Société Française d'Égyptologie 169-170, 51-61.

Rothe, R. D., W. K. Miller and G. Rapp 2008. *Pharaonic Inscriptions from the Southern Eastern Desert of Egypt.* Winona Lake, Indiana.

Säve-Söderbergh, T. and L. Troy 1991. New Kingdom Pharaonic Sites. The Finds and the Sites. SJE 5:2. Uppsala.

Sethe, K. 1930. Urkunden der 18. Dynastie. Erster Band. Historisch-Biographische Urkunden. Zweite verbesserte Auflage. Leipzig.

Simpson, W. K. 1963. Heka-nefer and the Dynastic Material from Toshka and Arminna. New Haven; Philadelphia.

Spalinger, A. 2013. "The Organisation of the Pharaonic Army (Old to New Kingdom)", in Moreno García (ed.), 393-478.

Török, 1. 2009. Between Two Worlds. The Frontier Region between Ancient Nubia and Egypt 3700 BC – 500 AD. PÄ 29. Leiden; Boston.

Valbelle, D. 2014. 'International Relations between Kerma and Egypt', in Anderson and Welsby (eds), 103-109.

Vila, A. 1975. La prospection archéologique de la Vallée du Nil. Au sud de la cataracte de Dal (Nubie Soudanaise), Fasc. 2. Les districts de Dal (rive gauche) et de Sarkamatto (rive droite). Paris.

von Pilgrim, C., forth. 'An Authentication Sealing of the "Ruler of Kush" from Elephantine', in A. J. Serrano and C. von Pilgrim (eds), From the Delta to the First Cataract. Leiden.

Žába, Z. 1974. The Rock Inscriptions of Lower Nubia (Czechoslovak Concession). Prague.

Zibelius, K. 1972. Afrikanische Orts- und Völkernamen in hieroglyphischen und hieratischen Texten. TAVO/B1. Wiesbaden.

Zibelius-Chen, K. 1994. 'Die Kubanstele Ramses' II. und die nubischen Goldregion', in C. Berger, G. Clerc and N. Grimal (eds), Hommages à Jean Leclant, 2. Nubie, Soudan, Éthiope. Bibliothèque d'Étude 106/2. Cairo, 411-417.

Preliminary report on some New Kingdom amphorae from the Korosko Road

Philippe Ruffieux and Mahmoud Suliman Bashir

The Korosko Road Project 2013, mainly aimed at recording hieroglyphic inscriptions in Sudanese Nubia's Eastern Desert, has also offered an opportunity to record material evidence of human presence in these remote areas, notably during the New Kingdom. The following is a brief preliminary report on a pottery discovery of particular interest.

Site KRP8 is located on the north-western edge of the Umm Nabari massif. It is a small sandstone hill approximately 200m in length, adjacent to the Wadi Tonaidba. New Kingdom hieroglyphic inscriptions are engraved on surfaces used at an earlier date for rock-carvings (see pp. 32-34). Apart from a dozen pottery sherds of various dates discovered around the hill, the most interesting pieces were found on its flat summit and down its steep sides to the *wadi*: more than 70 fragments of New Kingdom date, scattered over a large area. The fragments were concentrated around a small circular structure made of dry stones and lying close to the summit (Plate 1).



Plate 1. Remains of a circular dry stone structure on site KRP8, where the fragments of the amphora were found (photo D. A. Welsby).

These potsherds all come from a single amphora, as can be seen from the partly reconstructed profile (Figure 1, Plate 2). Its short neck ends in a slightly rolled rim, the shoulder being rounded into a medium-wide body. Although no handles were preserved, their starting point could be seen on some of the fragments, revealing a rather low position on the profile. A potter's mark consisting of two intersecting strokes was incised before firing beside the upper attachment of a handle. The general shape of this amphora corresponds to Hope's category *1a* (1989, 93-94; fig. 1, 1-5) and to Aston's type *B1* of MARL D amphorae (2004, 187-191; fig. 6, a-d), typical

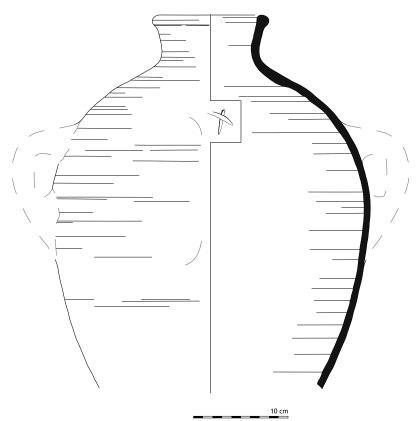


Figure 1. Profile of the amphora found on site KRP8 (drawing P. Ruffieux).

of the early to mid-18th Dynasty¹ and most probably inspired by *Late Bronze Age I* Canaanite amphorae commonly used to import such products as wine, oil, honey and resin from the Levant to Egypt (Bourriau 2004, 89-90). The fabric falls into the MARL D² family, a hard and dense fabric containing abundant limestone temper and largely employed for the production of Nile Valley amphorae during the New Kingdom.

An intact Egyptian amphora was discovered by the Italian CeRDO³ mission in 2004 and is now stored in the Sudan National Museum in Khartoum (inv. Nr 31405). Its profile is very similar to that of the vessel from site KRP 8 and likewise corresponds to the Egyptian standard amphorae of the early to mid-18th Dynasty (Plate 3). Based on surface observations, the fabric probably belongs to the MARL D family.

The archaeological context in which these pots were discovered is reminiscent of the situation along the Abu Ballas trail in the Egyptian Western Desert. During the Old Kingdom, a network of stations was established at regular intervals along this road, linking Dakhla Oasis to the Gilf



Plate 2. Fragments of the amphora from site KRP8 after reconstruction work (photo P. Ruffieux).

Kebir plateau, some 400km south-west, providing water for the caravans heading towards or returning from the Gilf Kebir, and using numerous donkeys as pack animals (Förster 2013).

Egyptian expeditions crossing the desert to the




Plate 3. Amphora from the CeRDO mission (photo J. Rossiter).

¹ See for example SJE's ordinary amphora type A01 IVG/0/l-m (Holthoer 1977, 97-99, and pls 22, 54), dated to the 18th Dynasty 'pre-Hatshepsut' for the type from Fadrus cemetery, site 185, and to Hatshepsut-Thutmose III for that of the Amenemhat tomb, site Q (for the dating, see Troy 1991, 220-227, 264 no 185/196; Säve-Söderbergh 1991, 188-189, 204-205).

² According to the Vienna System for the classification of pottery fabrics, see Nordström and Bourriau 1993.

³ Centro Ricerche sul Deserto Orientale, for these missions see Castiglioni and Castiglioni 2003; 2007; Castiglioni *et al.* 1995.



east of Nubia to reach the mining area, or cutting through the desert to reach the Nile upstream of the Fourth Cataract (Castiglioni and Castiglioni 2003, 47), must have included many individuals and donkeys, with a significant need for a secure water supply (Förster et al. 2013). The presence of other 'filling stations' along the Korosko Road may be suggested by pottery fragments discovered on other sites, notably KRP9, not far north of KRP8, where two MARL D sherds were found, very likely from an amphora, or the so-called rock shelter 'of Heganefer', close to the Egyptian border, in front of which large fragments of New Kingdom amphorae were discovered by the CeRDO mission (Castiglioni et al. 1995, 119). Site KRP12 should also be mentioned; it is located a few hundred metres south of KRP8, at the base of a large sandstone hill and was comprised of a wide scatter of Neolithic potsherds, tumuli burials, and a circular structure of dry stone set partly into the ground and closed with a sandstone slab (Plate 4). Although it proved to be empty, this



Plate 4. Circular dry stone structure closed by a sandstone slab, on site KRP12 (photo D. A. Welsby).

stone structure would have formed a good hiding place for an amphora and it bears some resemblance to the structure at KRP8. Stone circles were also discovered on the Abu Ballas trail, next to some New Kingdom amphorae deposits, but they were interpreted as watering or feeding devices for donkeys (Förster 2013, 301 and fig. 8; Hendrickx *et al.* 2013, 368 and figs 34-35).

The ongoing examination of the material, especially amphorae, found on the Korosko Road, will certainly provide interesting information concerning the organization and logistics of Egyptian expeditions sent out to these remote areas of the Eastern Desert. In this respect, the recent results of a number of studies carried out in the field of desert archaeology (see Förster and Riemer 2013) are of great value for comparison with the situation found along the Korosko Road.

Acknowledgements

We would like to thank the staff of the Sudan National Museum in Khartoum for granting us access to the CeRDO amphora, and to Pierre Meyrat for proofreading the English version of this text.

Bibliography

- Aston, D. A. 2004. 'Amphorae in New Kingdom Egypt', Ägypten & Levante 14, 175-213.
- Bourriau, J. 2004. 'The Beginnings of Amphora Production in Egypt', in J. Bourriau and J. Phillips (eds), Invention and Innovation. The Social Context of Technological Change 2: Egypt, the Aegean and the Near East, 1650-1150 BC. Proceedings of a Conference held at the McDonald Institute for Archaeological Research, Cambridge, 4-6 September 2002. Oxford, 78-95.
- Castiglioni, A. and A. Castiglioni 2003. 'Pharaonic Inscriptions along the Eastern Desert Routes in Sudan', Sudan & Nubia 7, 47-51.
- Castiglioni, A. and A. Castiglioni 2007. 'Les pistes millénaires du Désert Oriental de Nubie', Bulletin de la Société Française d'Égyptologie 169-170, 17-50.
- Castiglioni, A., A. Castiglioni and J. Vercoutter 1995. L'Eldorado dei Faraoni. Alla scoperta di Berenice Pancrisia. Novara.
- Förster, F. 2013. 'Beyond Dakhla: The Abu Ballas Trail in the Libyan Desert (SW Egypt)', in Förster and Riemer (eds), 297-337.
- Förster, F. and H. Riemer (eds) 2013. Desert Road Archaeology in Ancient Egypt and Beyond. Africa Praehistorica 27. Köln.
- Förster, F., H. Riemer, M. Mahir and F. Darius 2013. 'Donkeys to El-Fasher or how the present informs the past', in Förster and Riemer (eds), 193-218.
- Hendrickx, S., F. Förster and M. Eyckerman 2013. 'The Pharaonic pottery of the Abu Ballas Trail: 'Filling stations' along a desert highway in southwestern Egypt', in Förster and Riemer (eds), 339-379.
- Holthoer, R. 1977. New Kingdom Pharaonic Sites. The Pottery. Scandinavian Joint Expedition to Sudanese Nubia 5:1. Lund.
- Hope, C. A. 1989. 'Amphorae of the New Kingdom', in C. A. Hope, Pottery of the Egyptian New Kingdom: Three Studies. Victoria College Archaeology Research Unit, occasional paper 2. Burwood, 87-110.
- Nordström, H.-Å. and J. D. Bourriau 1993. 'Ceramic Technology. Clays and Fabrics', in D. Arnold and J. D. Bourriau (eds), An Introduction to Ancient Egyptian Pottery. Fascicle 2. Deutsches Archäologisches Institut Abteilung Kairo Sonderschrift 17. Mainz am Rhein, 143-190.
- Säve-Söderbergh, T. 1991. 'The Tomb of Amenemhet and the Princes of Teh-Khet', in Säve-Söderbergh and Troy, 182-211.
- Säve-Söderbergh, T. and L. Troy 1991. New Kingdom Pharaonic Sites. The Finds and the Sites. Scandinavian Joint Expedition to Sudanese Nubia 5:2. Uppsala.
- Troy, L. 1991. 'The Cemetery at Fadrus (No 185)', in Säve-Söderbergh and Troy, 212-293.


The West Bank Survey from Faras to Gemai 1. Sites of Early Nubian, Middle Nubian and Pharaonic Age

by H.-Å. Nordström London, 2014

xviii + 178 pages, 29 tables, 33 plates, 74 figures ISBN 978 1 901169 195

This volume completes the three-volume series devoted to the results of the survey and excavations conducted by the Sudan Antiquities Service between 1960 and 1963 during the UNESCO-sponsored Campaign to Save the Monuments of Nubia. The author reports in detail on the Pharaonic and earlier sites, the excavation of many of which he personally directed. Also heavily involved in the publication of the Scandinavian Joint Expedition's work on the opposite bank, he is ideally placed to provide a synthesis of the evidence for human activity in this part of the Nile Valley, now largely inundated.

Retail price £35. Available to members at the discounted price of £30 (p&p UK £4.90, overseas - Europe £9, rest of world £15)



Gabati


A Meroitic, Post-Meroitic and Medieval Cemetery in Central Sudan. Vol. 2: The Physical Anthropology


by Margaret A. Judd, with a contribution by David N. Edwards London 2012

xii + 208 pages, 110 tables, 15 figures, 66 maps, 73 colour plates ISBN 978 1 901169 19 7


The cemetery at Gabati, dating from the Meroitic, post-Meroitic and Christian periods was excavated in advance of road construction in 1994-5, the detailed report being published by SARS in 1998. This complementary volume provides an in-depth analysis of the human remains. A final chapter, a contribution from David Edwards, the field director of the project, in conjunction with Judd, assesses the archaeological results in light of continuing research in the region over the last decade and more.

Retail price £33. Available to members at the discount price of £29. (p&p UK £4.90, overseas - Europe £9, rest of world £15)





View upstream along the Wadi Murrat from the late 19th century Anglo-Egyptian fort. The pharaonic inscriptions are amongst the trees at the wadi edge in the far centre (photo D. A. Welsby).



Horus, Lord of the Desert. A natural rock outcrop along the route from Buhen towards Wadi Murrat (photo D. A. Welsby).