SUDAN & NUBIA

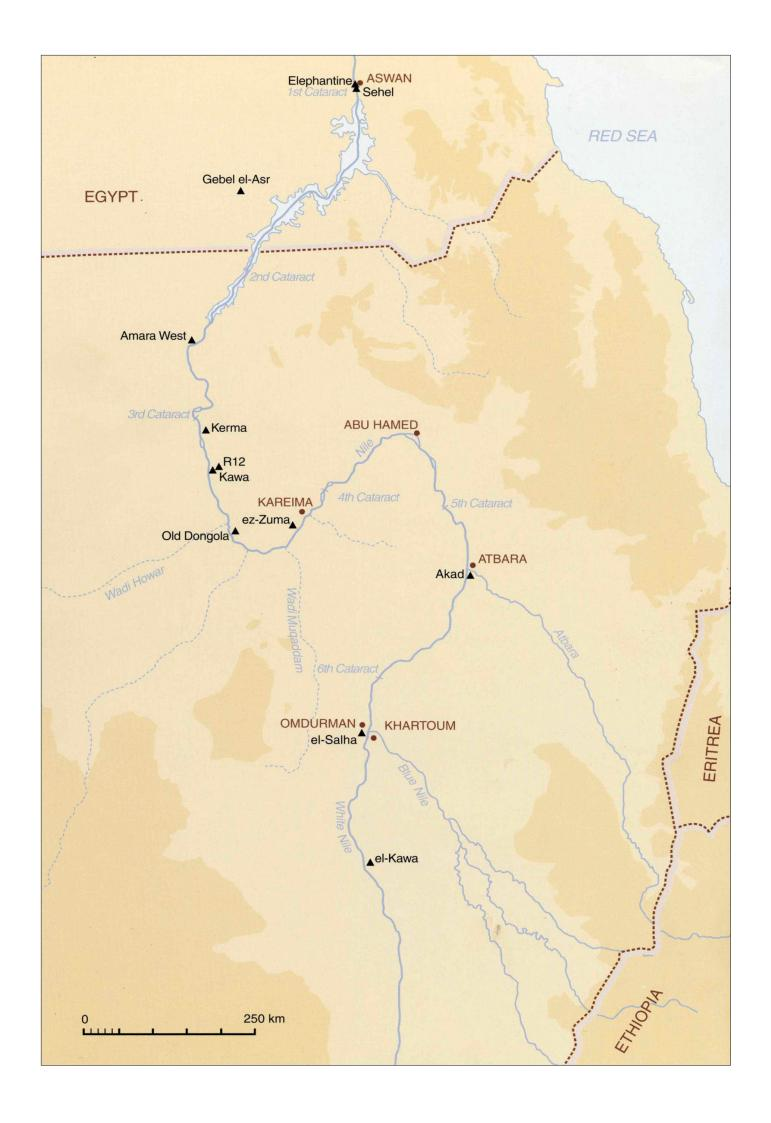
The Sudan Archaeological Research Society



Bulletin No. 6

2002





SUDAN & NUBIA

The Sudan Archaeological Research Society



Bulletin No. 6

2002

73

Contents

-		•			
In	tro	าสา	IIC	t10	111

١	Vıvıan Davıes	-

Reports

The Second Excavation Season at R12, a Late Neolithic	2
Cemetery in the Northern Dongola Reach	
Sandro Salvatori and Donatella Usai	
Ceramic Traditions and Cultural Territories:	8
the "Nubian Group" in Prehistory	

Maria Carmela Gatto	
Nubians on Elephantine Island	20
Dietrich Rona	

Diethen Raue	
Survey at Chephren's Quarry, Gebel el-Asr,	25
Lower Nubia: 2002	

Per Storemyr, Elizabeth Bloxam, Tom Heldal and Abdou Sa	lem
The 2001-2002 Season of Excavation at Kerma:	30

a summary		
Charles Bonnet		

Publishing Amara West: a progress report	31
Patricia Spencer	
The Kushite Town and Cemetery at Kawa,	

the 2001-2002 season	
Survey and excavations	32
Derek A. Welsby	
C. 1.11 1.1 C. 1. W. II D	20

Stabilisation and Investigation of the Wall Paintings	38
Claire Heywood	
Does Aten Live On in Kawa (Kówwa)?	42
II D.11 1M 1 1I.1.1II	

Herman Bell and Muhammad Jalal Hashim	
Preliminary Report on Rescue Excavations at Akad Mohamed Faroug A. Ali	47

Mohamed Faroug A. Ali	
Eastern Desert Ware, a first introduction	53
Hans Barnard	
Old Nubian Houses of Schol Island	58

Old Nublan Houses of Schen Island	50
Ossama A. W. Abdel Meguid	
Archaeological Discoveries along the East Bank	64
of the White Nile, 1997-2000	
Khider Adam Eisa	

The Is.I.A.O. el-Salha Archaeological Project	67
Donatella Usai and Sandro Salvatori	

Survey and Excavations between Old Dongola and ez-Zuma

Bogdan Zurawski

Miscellaneous 86

Front Cover: An apostle from the mural in the chapel at Banganarti containing the king's portrait.

Introduction

Vivian Davies

At the time of writing (mid-September 2002), the 10th International Conference for Nubian Studies has just finished, generously hosted by colleagues in the Università di Roma "La Sapienza". The large number of papers delivered shows how rapidly the subject of Middle Nile studies is growing, with significant advances in knowledge achieved since the last conference held in Boston four years ago, an encouraging state of affairs, to which the content of this present volume bears further witness. There was, however, one hugely important issue which overshadowed the event: the looming crisis of the new dam at the Fourth Cataract.

As reported by the Sudanese delegation, preparatory work for the dam has now begun and actual building will start in two years. It is expected to take a further seven years to complete. In an unwelcome echo of the Aswan High Dam scheme, the reservoir created will flood over 170km of the Nile Valley between the Fourth Cataract and Abu Hamed, enveloping, as we now know from preliminary surveys, thousands of archaeological sites - artefact scatters, settlements, cemeteries and rock-drawings dating from the Palaeolithic to the Islamic Periods. Very little is known about these sites; for the most part only that they exist. Our Sudanese colleagues are urgently appealing for assistance, so that as much as possible of the record may be investigated and documented before the area is lost to knowledge for ever. In response, SARS is this winter launching a campaign of rescue excavation in a region which we recently surveyed (see Sudan & Nubia 4 [2000], 51-7), but an extensive international effort will be required if any serious impact is to be made. Our next international colloquium, to be held at the British Museum on 8 May 2003, will focus on the dam emergency. All colleagues with an interest in helping are invited to attend.



Ceramic Traditions and Cultural Territories: the "Nubian Group" in Prehistory

Maria Carmela Gatto

This paper¹ is devoted to defining the prehistoric "Nubian Culture Group" (*sensu* Clarke 1967) using pottery as the "cultural marker".

deserts. Most groups analysed here are nomadic shepherds in the Nubian-Sudanese area, farmers in Egypt, and huntergatherers and fishermen in the Butana-Gash area. In the case of the A-Group, the economic structure seems to be based on both stock-raising and agriculture, as well as on trading (Nordström 1972; 1996; forth.; Gatto 1993; 1997; 2001).

Chronologically, this study covers a period of 2000 years, from the beginning of the 6th up to the end of the 5th millennium bp. For comprehension, the time span has been divided into four phases:

1st phase 6000 – 5500 bp (c. 5000 – 4500 BC)

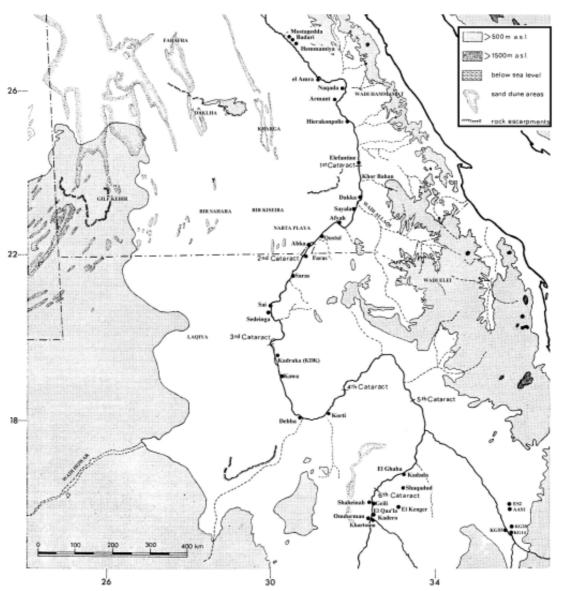


Figure 1. Map of the Nile Valley and surrounding deserts with key-sites mentioned in the text (revised version from Nordström 1972, Pl. 1).

The research area (Figure 1) includes the Nile Valley itself, from Middle Egypt up to Khartoum, and neighbouring

In order to define a culture group it is important first to delimit its territory, as well as those of surrounding groups. This is not an easy task, due to the high mobility of some

¹ This is a short summary of my PhD dissertation on "Ceramic Traditions and Cultural Territories in the Late Prehistory of Northeastern Africa", defended in 2001 at the Istituto Universitario Orientale, Naples

groups, resulting in few archaeological traces left in the territory itself.

The "Theory of Style", defined by Wiessner (1983, 1984, 1985) can be very useful in this sense, as already proved by Sampson (1988) in his work, *Stylistic Boundaries among Mobile Hunter-Foragers*, in South Africa. Following this theory, an artefact's shape and decoration are distinctive markers of a group. They are called by Wiessner "emblemic style".

Emblemic markers are distributed in the territory following the kind of exploitation made by the group: in the core area their presence will be higher than in the annual range area, as well as in the lifetime range area. Of course, the same kind of distribution can be recorded for other groups. Therefore, a territory can be at the same time a core area, an annual range area and a lifetime range area of different groups.

The "Theory of Style" can be used also to detect a culture group. Instead of having territorial borders of a single unit, it is possible to single out territorial borders of units sharing some cultural elements but differing in others. Any-

the former case they are defined as 'emblemic style', in the latter case they are labelled "emblemic traditions" or "ceramic traditions".

These terms are used to define pottery types that share the same attribute, such as the decorative technique, the stylistic motif, the surface treatment, the shape and the fabric, or more than one attribute. This means that a ceramic tradition can be determined by one attribute or a group of attributes not typical for others. For example, in this context Rippled and Black Topped Wares have the surface treatment as their main attribute, while Hard Pink Pottery is defined by the fabric and Beaker type by the shape.

The methodological approach used here has been partially conditioned by the heterogeneity of the available data. It should be remembered that research in many regions is still in a preliminary stage and the addition of new data will change our knowledge of these cultures.

In consequence, a revision of the social, cultural and economic aspects of each cultural unit, as known from the lit-




Figure 2. Seriation Analysis for Phase 1: 6000-5500 bp.

way, it is important to remember that territorial borders are always changing, for demographic, ecological and cultural reasons and, therefore, detecting them can be quite difficult.

Pottery is one of the best emblemic markers of a culture. It is possible to use single attributes or a group of attributes as markers of a cultural unit or an entire culture group. If in

erature, has been made in order to have an up-to-date catalogue. Single sites, related in a general way to the Neolithic phase of one area, have been described as a single unit, so as to find their exact cultural attribution afterwards. The catalogue includes published and unpublished data, the latest mostly collected by myself, both in museums² and on field



excavations³.

The next step was to formalise the ceramic terminology in use and to make a new description of every pottery type, published and unpublished, so to have just one comparable typology for all of North-eastern Africa. Following this revision many ceramic groups or ceramic traditions were singled out. They can be related to different cultural units, whether contemporaneous or not and found in different regions.

The main attribute chosen to define the groups is the decoration, particularly the technique, the implement used and the motif. A similar approach, based mainly on the analysis of the decorative technique, was proposed by Caneva (1987, 1988; Caneva and Marks 1990) for the Prehistoric Saharan and Sudanese pottery and is now accepted also for other African contexts. When this attribute was not distinctive of a group of pots, the shape or the fabric was chosen instead. In one case, the A-Group Incense Burners, the function became the main attribute. However, to date they are found only in the A-Group culture and, for this reason, are not relevant to this research.

In total, 105 types belonging to 18 main classes were recorded. From these, 49 ceramic traditions, emblemic markers of a cultural unit and/or a culture group, were identified:

- 1. Scraped
- 2. Burnished
- 3. Slipped
- 4. Black Topped (Colour plates IV-VII)
- 5. Black Rimmed
- 6. Rippled
- 7. Beakers
- 8. Pattern Burnished
- 9. Hard Pink
- 10. Painted
- 11. Knobbed
- 12. Red Topped
- 13. Incised Set of Lines
- 14. Incised Wavy Line Pattern
- 15. Incised Panelled Lines
- 16. Incised Arch-Shaped Lines
- 17. Incised Horizontal Break Lines
- 18. Incised Cross Hatching
- 19. Incised Chatter Marked
- 20. Incised Herring Bone Pattern
- 21. Incised Lagiya-Type
- 22. Incised Geometric Pattern
- 23. Incised Finger Channelling
- ² Thanks to J. Spencer, B. Adams, M. Trad, B. Barich, H.-Å. Nordström, I. Caneva, L. Kzyzaniak, J. Reinold, F. Wendorf, A. Marks, R. Fattovich, L. Sist.
- ³ I should like to thank Renée Friedman and Joseph Hobbs (pers. comm.; 2002), Colin Hope (pers. comm.; 2002), Fred Wendorf and Kit Nelson (pers. comm.) and Mathias Lange (pers. comm.; forth.) for giving me information about their unpublished data on the Wadi Hammamat grave, Dakhla sites, Nabta cemeteries and the Laqiya sites respectively.

- 24. Rocker Dotted Zigzag
- 25. Rocker Dashed Zigzag
- 26. Rocker Plain Zigzag
- 27. Rocker Dotted Zigzag Unevenly Serrated Edge
- 28. Rocker Zigzag Fish-scale Pattern
- 29. Rocker Opposed Triangles
- 30. Rocker Dotted Wavy Line
- 31. Rocker Leiterband
- 32. Rocker Geometric Pattern
- 33. Alternately Pivoting Stamp Horizontal Lines
- 34. Alternately Pivoting Stamp Dotted Wavy Line
- 35. Alternately Pivoting Stamp Panelled Lines
- 36. Alternately Pivoting Stamp Smocking Pattern
- 37. Simple Impression Thumb Pattern
- 38. Simple Impression Fingernail Pattern
- 39. Simple Impression Herring Bone Pattern
- 40. Simple Impression Cross Hatching
- 41. Simple Impression Set of Lines
- 42. Simple Impression Geometric Pattern
- 43. Simple Impression Stippled Lines
- 44. Simple Impression Dragged
- 45. Simple Impression Stylus
- 46. Simple Impression Double Pronged
- 47. Simple Impression Punched
- 48. Roulette/Mat Impression
- 49. Incense Burners

Rough Ware is not included in the above list because it is never a marker of any culture. Moreover, the same kind of decorative motif can be made using different techniques: the dotted wavy line pattern can be obtained with both the Rocker and the Alternately Pivoting Stamp Impressions, while the Herring Bone Pattern and the Cross Hatching can be made with both Incision and Simple Impression. That is why the technique is more important than the motif: the latter can be copied by other groups but not the former.

Some ceramic traditions are trans-cultural: they can originate in one group and then be adopted by another. Alternatively they can be produced at the same time, in two different groups, which are probably both part of a Techno-complex, a number of culture groups sharing some traits but differing in others (Clarke 1967, 357, fig. 40).

Emblemic styles change over time. In the first phase, from 6000 to 5500 bp, pottery is mostly decorated with impressed or incised motifs covering the entire exterior surface of the pot and forming many kinds of patterns. Later, decorations became fewer and quite standardised. At the same time, other emblemic styles, related to the development of new groups, appear. They usually do not have plastic decorations, but just surface treatments, such as burnishing, slipping and black topping, or different kinds of decorative techniques, for example, rippling and painting.

In order to have the presence/absence variable useful for statistical analysis, the 49 ceramic traditions were related to different cultural units found in the research area and were divided into the already mentioned chronological phases. When the dates were uncertain, sites or cultural units were divided following only my direct analysis.

With the presence/absence variable, the only one available in this context, only seriation and the correspondence analyses have shown distinctive cultural groups. The seriation analysis for Phase 1 (Figure 2) shows that part of the ceramic tradition is exclusively connected with cultural units found in the Dakhla, Nabta and Wadi Howar regions, and some others to the cultures from the Butana-Gash area. However, the bulk of pottery traditions can be found in most units of the Western Desert and the Nubian and Sudanese Nile Valleys, even if regional differences can be brought to light, particularly between the Second Cataract Region and the other areas. In this respect, five cultural groups can be identified: the Egyptian, the Nubian, the Sudanese and the Butana-Gash; the Laqiya area has its own typical tradition that cannot be found anywhere else in the research area.

In Phase 2 (Figure 3) the distinction between the different culture groups starts to become quite clear. The Egyptian Group this time includes Nabta, Dakhla and Upper Egypt with the Badarian Culture. For this period there are no available data from the Eastern Desert, although, it can be readily assumed that this area was still within the territory of this group. The Sudanese Group, on the other hand, is confined to the Khartoum Region. Both the Wadi Howar and the Gilf Kebir areas are outside of the Nilotic circuit. Finally, the

Nubian Group includes not only the Abkan Culture of the Second Cataract Region, but also the Karat Group of the Dongola Reach and the Abkan-related Group found in Laqiya. Evidence from the Gilf Kebir and the Wadi Elei in the Atbai Region can also be added.

During Phase 3 (Figure 4) the relationship between ceramic traditions and culture groups becomes more confused. Apart from the Naqada Culture, the only one forming the Egyptian Group, which is quite different from the other units because of its connection with the Delta and the Near East, all cultures can be divided into two groups. One is the Sudanese Group, this time including the Khartoum Region, Upper Nubia and the Gilf Kebir; the other is the Nubian Group, which includes Lower Nubia, Nabta, Dakhla, the Wadi Elei and Site KG 28 in the Butana Region. However, it should be noted that within these groups two other sub-groups can be detected: respectively the Gilf Kebir/El Kenger Middle and the A-Group/Sheikh Muftah.

Seriation in Phase 4 (Figure 5) highlighted a new clear distinction between groups. The Egyptian Group is still composed only of the Naqada Culture, while the Nubian Group includes only the A-Group Culture from Lower Nubia and Laqiya. However, evidence from Upper Nubia and the Neolithic of Khartoum appears to indicate that the Egyptian Group was connected with both the Sudanese and the Nubian Groups. The presence in both Upper Nubia and Khartoum of sites related to two culture groups suggests an




Figure 3. Seriation Analysis for Phase 2: 5500-5000 bp.



Phase3 Inp. Correl.: 0.1099 Out. Correl.: 0.7738 % Variance: 26.1152

Incised Panelled Lines
SI Strippted Lines
Rocket Defined Trips use
APS Horizontal Lines
SI Strippted Lines
SI Star of Lines
Rocket Defined Tigasa
Bannished
Bannished
Rocket Plain Zigasa
Rippied
Bannished
Rocket Plain Zigasa
Rippied
Rocket Plain Zigasa
Rippied
Rocket Plain Zigasa
Rippied
Routenettic Pattern
Scrapped
Routenettic Pattern
Scrapped
Incised Geometric Pattern
Silpped
Incised Geometric Pattern
Silpped
Incised Finger Chammelling
Pattern
Silpped
Pattern
Silpped
Pattern
Silpped

Wadi Howar Laqiya Phasi El Kenger Middle Late Neolithic Gilf Kebir KDK18 El Qaa'la2 KDK2 Ethai Settlement El Qaa'la1 Sedeinga KDK 21 Late Neolithic Nabta Late Abkan Sai KG28 Early A-Group Early Sheikh Muttah Amratian Eastern Desert Amratian



Wadi Hewar Laqiya Phase El Kenger Middle Late Neolithic Gilf Kebir KDK18 El Qaa'la2 KDK2 Ethai Settlement El Qaa'la1 Sedeinga KDK 21 Late Neolithic Nabta Late Abkan Sai KG28 Early A-Group Early Sheikh Muftah Amratian Eastern Desert Amratian

SI Herring Bone Pathern
SI Stappled Lines
Rocker Dotted Zigzag use
APS Herizental Lines
SI See of Lines
Forcing Dotted Zigzag
Rippled
Burnisched
Pathern Burnisched
Pathern Burnisched

Figure 4. Seriation Analysis for Phase 3: 5000-4500 bp.

Phase4 Inp. Correl.: -0.8991 Out. Correl.: 0.7088 % Variance: 24.2685

Recker Detted Zigzag use
Beakens
Recker Plante Zigzag
Recker Plante Zigzag
Recker Plante Zigzag
Ricised Set of Lines
Incised Geometric Pattern
APS Horizontal Lines
Riggled
Black Topped
Si Horing Bene Pattern
Si Set of Lines
Burnished
Hand Plant

Wadi Howar Leiterband Phase Late Sheikh Muftah Kawa Ethai Settlement Kadada KDK1 Laqiya A-Group Late A-Group Shaheinab Cemetery Omdurman Cemetery Butana Group Gerzean Eastern Desert Gerzean



Wadi Howar Leiterband Phase Late Sheikh Muftah Kawa Ethai Settlement Kadada KDK1 Laejya A-Group Late A-Group Late A-Group Shaheinab Cemetery Omdurman Cemetery Butana Group Gerzean Eastern Desert Gerzean

Rocker Dotted Zigzag use Beakers
Beakers
Brocker Dotted Zigzag
Brocker Plain Zigzag
Brocker Pathern
Rippled
Black Topped
Si Herring Bone Pathern
Si Set of Lines
Burnished
Si Geometric Pathern
Si Set of Lines
Burnished
Si Geometric Pathern
Painted
Rocker Geometric Pathern
Painted
Brocker Geometric Pathern
Painted
Hard Plaik

Figure 5. Seriation Analysis for Phase 4: 4500-4000 bp.

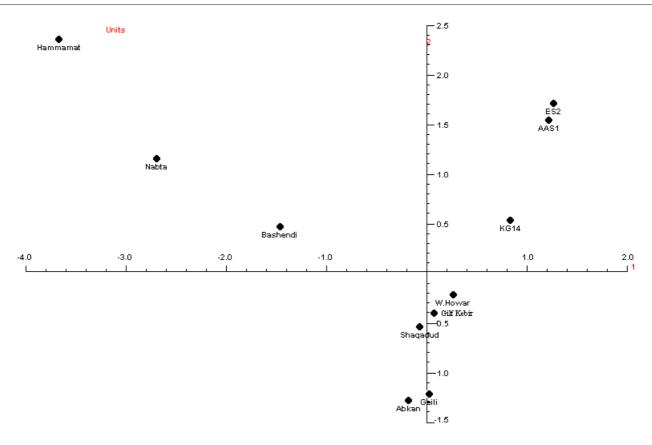


Figure 6. Correspondence Analysis for Phase 1: 6000-5500 bp.

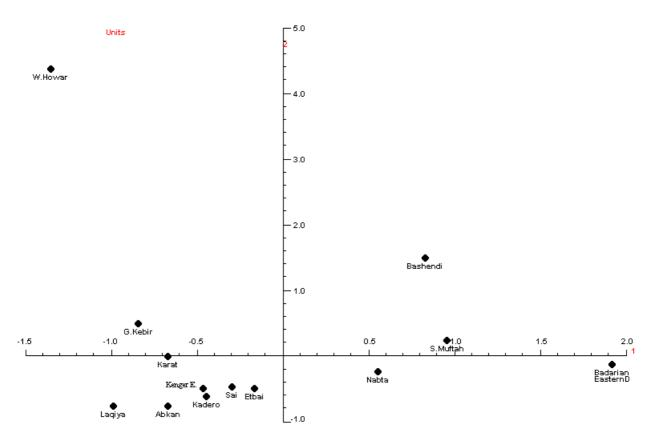


Figure 7. Correspondence Analysis for Phase 2: 5500-5000 bp.



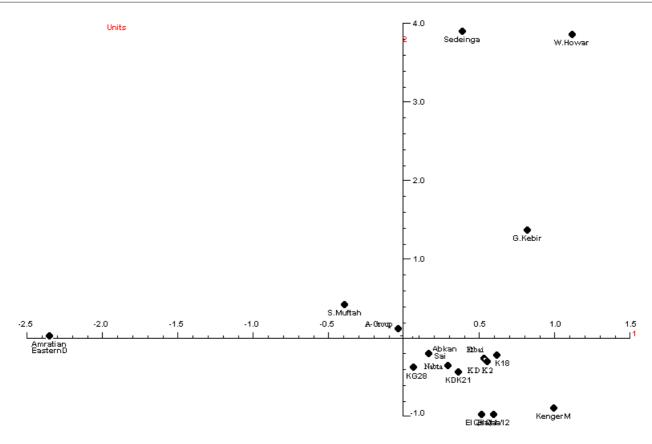


Figure 8. Correspondence Analysis for Phase 3: 5000-4500 bp.

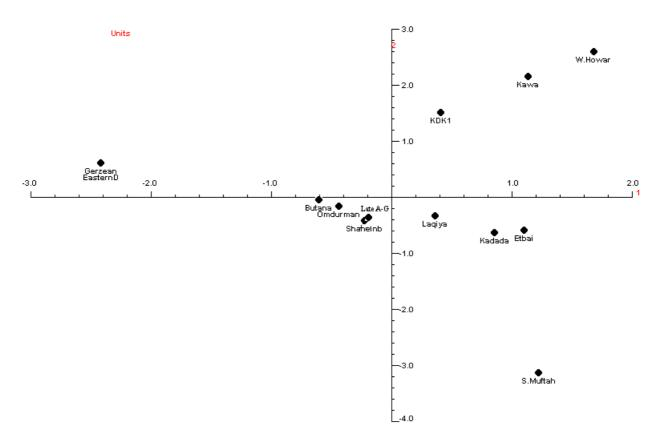


Figure 9. Correspondence Analysis for Phase 4: 4500-4000 bp.

intra-regional cultural dynamic much more complex than was previously thought. The Gilf Kebir, the Wadi Howar and the Butana-Gash areas remain outside the Nilotic circuit.

The correspondence analysis confirms the seriation results. Moreover, in the first phase (Figure 6) groups are clearly distinguishable. In the second phase (Figure 7) intragroup differences are noticeable, particularly within the Egyptian Group and between the Sudanese Group and the Nubian Group. During the third phase (Figure 8) most of the cultural units seem directly or partially related to the Nubian Group, this time composed of two different cultural units: the Abkan and the A-Group. Finally, in the fourth phase (Figure 9) culture groups became smaller as they were partially dismembered.

Focusing on the Nubian Group, the following development can be suggested. From around 6000 to 5500 bp the

Nubian Group originated in the Second Cataract Region with the Abkan Culture. Until now, it was thought that the Early Abkans were fishermen settled only along the Nile (Nordström 1972, 15-17).

From the end of this phase up to the end of the 6th millennium bp, the Abkan, with its developed phase, can be found in the core area; in other surrounding regions, such as Upper Nubia, there is evidence of this culture on Sai Island, in the Dongola Reach with the Karat Group, and at Laqiya. Unfortunately, the relationship with the Wadi Elei graves is still doubtful. If these graves were related to the Abkan Culture, as can be supposed, this funerary evidence would be the first for this culture and, so, for the Nubian Group. However, it is my opinion that some cemeteries in the Kadruka area can be related to the Developed Abkan culture as well. The economic structure of this phase is still related to fishing activities, while evidence from the deserts and from the

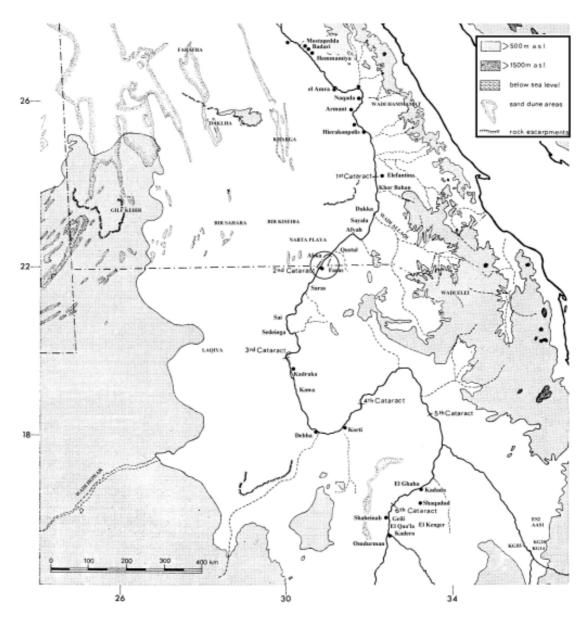


Figure 10. Hypothetical territorial borders of the Nubian Group during Phase 1.



Dongola Reach is clearly connected with pastoral groups. In consequence, it can be said that from this period the Nubian Group became a "Neolithic society", with a productive economy mainly based on stock-raising.

From the beginning of the 5th millennium bp, the Terminal Abkan culture can be found along the Nubian Nile Valley, while evidence from the deserts and from the Dongola Reach is lacking. However, the cemeteries found in the Gebel Nabta area by the Combined Prehistoric Expedition can be related to this phase. It is my view that some cemeteries from Kadruka can be Terminal Abkan funerary sites, in spite of their radiocarbon dates. For this phase too the literature describes the Abkan economic activities as dominated by fishing. However, the newly available data appear to contradict this. Unfortunately, the Abkan Culture has never been studied in depth, which is why much information is still lacking. Regarding Abkan artefacts, in the last phase they are particu-

larly influenced by the Early A-Group Culture of Upper Lower Nubia.

The A-Group originated in the Dakka-Sayala area at the beginning of the 5th millennium bp (Gatto 1993; 1998; 2000). It can be suggested that this group came from the Atbai Region (Wadi Allaqi and surroundings), where possible pastoral segments of the Abkan Group, connected with the Egyptian Cultures from the North, were previously located (Gatto 2001). Moreover, the A-Group was strongly connected with the Naqada Culture, sharing with it many economic, social and religious elements.

During the second half of the 5th millennium bp the A-Group replaced the Abkan Culture in the Second Cataract Region. Pastoral segments of it have been recorded at Laqiya, but it seems quite sure they can be found in both the Eastern and Western Deserts. On the other hand, Upper Nubia does not seem to have been part of the A-Group territory, even

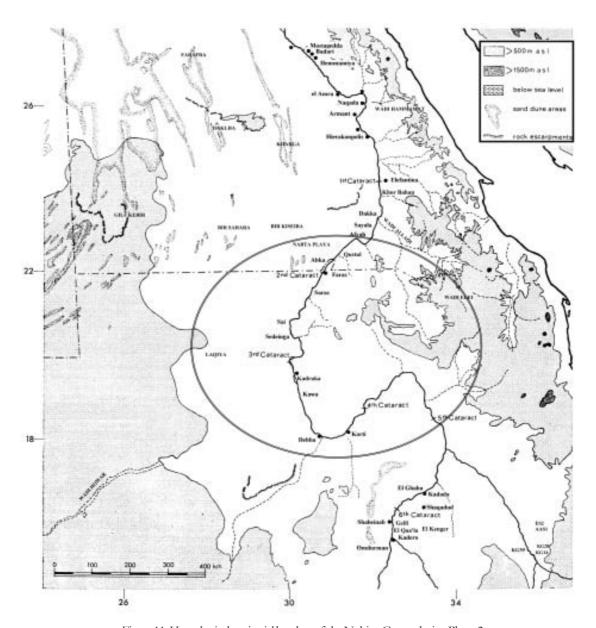


Figure 11. Hypothetical territorial borders of the Nubian Group during Phase 2.

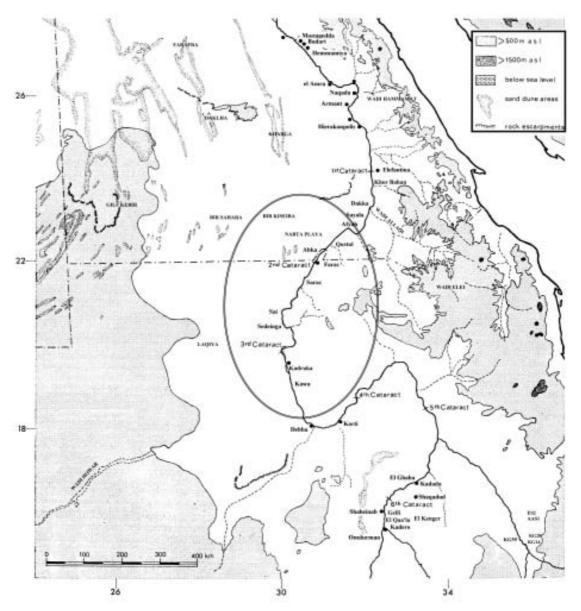


Figure 12. Hypothetical territorial borders of the Nubian Group during Phase 3.

if some pottery found there is very similar to that of the A-Group.

It can be suggested that after the Abkan, Upper Nubian cultures broke with the Lower Nubian A-Group and, due to a strong connection with the Khartoum Region, developed a proper Late Neolithic phase, maybe related to the succeeding Pre-Kerma Culture.

The Gilf Kebir, Nabta and Dakhla regions at different times and in different ways were part of the Nubian Group. In particular, Nabta, at the beginning of the Egyptian Group, was included in the Nubian Group during the Naqada period.

To summarise:

- the core area of the Nubian Group seems to have been the Second Cataract Region where, at the beginning of the 6th millennium bp, the Abkan Group likely originated (Figure 10).

- during the Developed Abkan the Nubian Group territory included the Second Cataract Region, Upper Nubia, Laqiya and maybe the Atbai (Figure 11).
- the Terminal Abkan phase, dated around the first half of the 5th millennium bp, can be recorded in the Second Cataract Region, Upper Nubia and probably in the Nabta-Kiseiba area (Figure 12). However, for this period new data are required in order to confirm this statement.
- at the same time, in the upper part of Lower Nubia, a new cultural unit originated: the Early A-Group adding, for the first time, the Sayala/Dakka area to the Nubian territory (Figure 13).
- finally, during the second half of the millennium, the A-Group Culture is found in Lower Nubia, Laqiya and probably also at Nabta and the Wadi Elei (Figure 14).



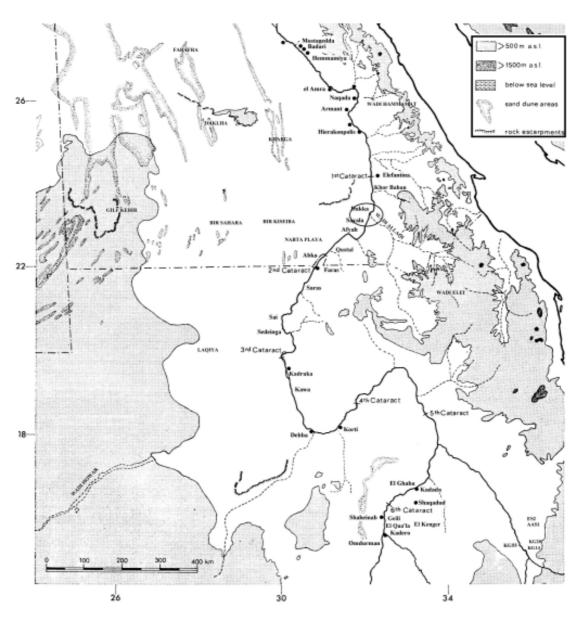


Figure 13. Hypothetical territorial borders of the Nubian Group during Phase 4: the A-Group and Abkan territories at the beginning of the phase.

At this point I hope it is clear that Nubian Cultures were not confined to the Nile, as the Nubian territory was much wider than previously thought. Unfortunately, the periphery of this territory is still almost unknown, while the core area, Lower Nubia, is already lost under Lake Nasser. In consequence, new research in the periphery areas should be expanded. At the same time, it may be noted that new data have been collected for the Abkan Culture: it is not a fishing group for the entire period of its development but a pastoral group, as are all the others in the research area, with a social organisation and funerary practices. Moreover, Abkan related sites are present not only in the Second Cataract Region but also in Upper Nubia and in both the Eastern and Western Deserts.

Bibliography

Caneva, I. 1987. 'Pottery Decoration in Prehistoric Sahara and Upper Nile: A New Perspective', in B. E. Barich (ed.). *Archaeology and Environment in the Libyan Sahara*. BAR 368, Oxford, 231-254.

Caneva, I. 1988. El Geili: The History of a Middle Nile Environment, 7000 BC-AD 1500. BAR 424, Oxford.

Caneva, I. and A. Marks 1990. 'More on Shaqadud Pottery: Evidence for Saharo-Nilotic Connections during the 6th-4th Millennium BC', Archéologie du Nil Moyen 4, 11-35.

Clarke, D. L. 1967. Analytical Archaeology. London.

Friedman, R. F. and J. Hobbs 2002. 'A "Tasian" Tomb in Egypt's Eastern Desert', in R. F. Friedman (ed.), *Egypt and Nubia. Gifts of the Desert*. London, 178-191.

Gatto, M. C. 1993. Ambiente e società nella Nubia del V° millennio a.C. Unpublished MA dissertation, University of Rome 'La Sapienza'.

Gatto, M. C. 1997. La cultura protostorica dei Gruppi-A in Bassa Nubia (Egitto, Sudan)', *Archeologia Africana – Saggi Occasionali* 3, 37-46.

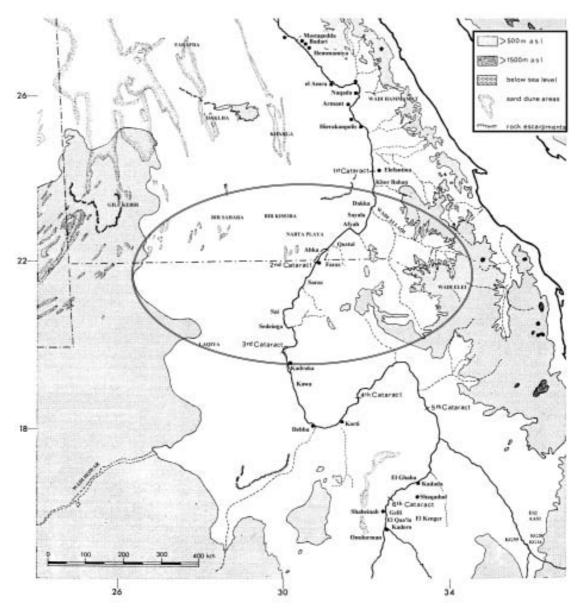


Figure 14. Hypothetical territorial borders of the Nubian Group during Phase 4: the A-Group territories at the end of the phase.

Gatto, M. C. 1998. 'A-Groups: a Complex Society of Lower Nubia', in F. Alhaique *et al.* (eds). *Proceedings VIII° Congress IUSSP – Workshops* Vol. 1, Forlì, 515-519.

Gatto, M. C. 2000. 'The Most Ancient Evidence of the A-Group Culture in Lower Nubia', in L. Krzyzaniak, K. Kroeper and M. Kobusiewicz (eds). Recent Research into the Stone Age of Northeastern Africa. Poznan, 105-117.

Gatto, M. C. 2001. 'Ricerche sulla tarda preistoria della Bassa Nubia', in L. Bongrani and S. Giuliani (eds). *Atti I' Giornata di Studi Nubiani*. Roma, 25-33.

Hope, C. A. 2002. 'Early and Mid-Holocene Ceramics from the Dakhleh Oasis: Traditions and Influences', in R. F. Friedman (ed.), *Egypt and Nubia. Gifts of the Desert.* London, 39-61.

Lange, M. (forth.). 'Finds of the A-Group from the Laqiya-Region (Eastern Sahara, Northwest-Sudan)', in L. Krzyzaniak et al. (eds). Cultural Markers in the Late Prehistory of Northeastern Africa and our Recent Research. Poznan.

Nordström, H-Å. 1972. Neolithic and A-Group Sites. Uppsala. Nordström, H-Å. 1996. "The Nubian A-Group: Ranking Funerary $Remains', Norwegian {\it Archaeological Review} 29/1, 17-39.$

Nordström, H-Å. (forth.) 'The Nubian A-Group: Perceiving a Social Landscape', in T. Kendall (ed.). Proceedings of the 9th International Conference of Nubian Studies. Boston.

Sampson, C. G. 1988. Stylistic Boundaries among Mobile Hunter-Foragers. Washington and London.

Wiessner, P. 1983. 'Style and Social Information in Kalahari San Projectile Points', *American Antiquity* 48, 253-276.

Wiessner, P. 1984. 'Reconsidering the Behavioural Basis of Style', Journal of Anthropological Archaeology 3, 190-234.

Wiessner, P. 1985. 'Style or Isochrestic Variation? A Replay to Sackett', American Antiquity 50, 160-166.