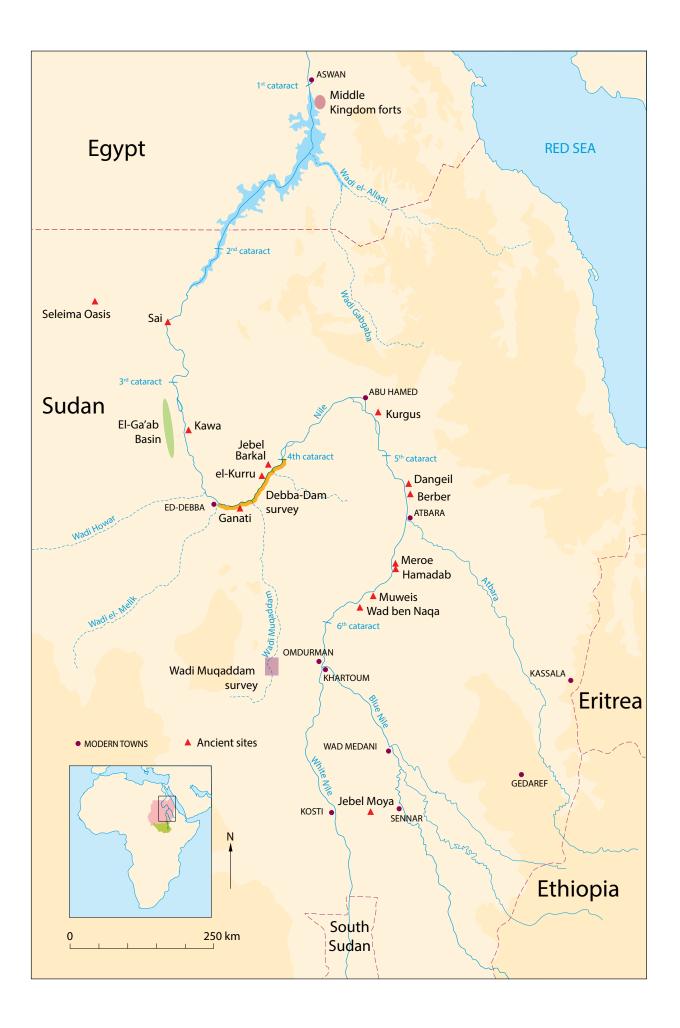
## SUDAN & NUBIA The Sudan Archaeological Research Society Bulletin No. 19 2015







# SUDAN & NUBIA

2

## The Sudan Archaeological Research Society

Contents

#### Kirwan Memorial Lecture

Meroitic royal chronology: the conflict with Rome	
and its aftermath	
Janice W. Yelllin	

#### Reports

Reports	
Middle Stone Age and Early Holocene Archaeology in Central Sudan: The Wadi Muqadam	16
Geoarchaeological Survey Rob Hosfield, Kevin White and Nick Drake	
-	20
Newly Discovered Middle Kingdom Forts in Lower Nubia	30
James A. Harrell and Robert E. Mittelstaedt	
The Pharaonic town on Sai Island and its role	40
in the urban landscape of New Kingdom Kush	40
Julia Budka	
In a Royal Cemetery of Kush: Archaeological	
Investigations at El-Kurru, Northern Sudan, 2014-15	
Introduction	54
Geoff Emberling, Rachael J. Dann	
and Abbas Sidahmed Mohamed-Ali	
Cultural Heritage at El-Kurru	54
Abbas Sidahmed Mohamed-Ali	
Documentation and Conservation of the	57
Painted Tombs: Progress Report	
VIL and XRF Analysis of the Painted tombs	
Rikke Therkildsen	50
Visualizing the Painted Tombs	58
Sarah M. Duffy	60
Excavation of Pyramid Ku. 1 Geoff Emberling	00
The Pyramid Chapel Decorations of Ku. 1	63
Janice W. Yellin	05
A Mortuary Temple at El-Kurru	65
Geoff Emberling	00
Meroitic Graffiti in the Mortuary Temple	67
Sebastian Anstis	
Some Remarks on Stonemasons' Marks in the	68
Mortuary Temple	
Tim Karberg	
Conclusions and Prospects	69
Geoff Emberling, Rachael J. Dann	
and Abbas Sidahmed Mohamed-Ali	
The Qatar-Sudan Archaeological Project –	71
Excavations and other activities at Kawa	
in the 2014-15 season Derek A. Welsby	
$L^{\prime}$	



Bulletin No. 19 2015

The Meroitic Palace and Royal City Marc Maillot	80
The Qatar-Sudan Archaeological Project at Dangeil Satyrs, Rulers, Archers and Pyramids: A Miscellany from Dangeil 2014-15 Julie R. Anderson, Mahmoud Suliman Bashir and Rihab Khidir elRasheed Dangeil: Excavations on Kom K, 2014-15	88 95
<i>Sébastien Maillot</i> The Meroitic Cemetery at Berber. Recent Fieldwork	97
and Discussion on Internal Chronology Mahmoud Suliman Bashir and Romain David	)
The Qatar-Sudan Archaeological Project – Archaeology and acoustics of rock gongs in the ASU BONE concession above the Fourth Nile Cataract, Sudan: a preliminary report <i>Cornelia Kleinitz, Rupert Till and Brenda J. Baker</i>	106
The Qatar-Sudan Archaeological Project – The Meroitic Town of Hamadab and the Palaeo-Environment of the Meroe Region <i>Pawel Wolf</i>	115
The 2015 Season of Excavations at Kurgus Andrew Ginns	132
Plant Macro-remains Recovered from El-Hamra Christian Complex Excavation in El-Ga'ab Depression, Sudan <i>Ikram Madani, Yahia F. Tahir and Hamad M. Hamdeen</i>	143
QSAP Dam-Debba Archaeological Survey Project (DDASP). Preliminary Results of the second season <i>Fanzi Hassan Bakhiet</i>	149
Archaeology at Selima Oasis, Northern Sudan – recent research Friederike Jesse, Coralie Gradel and Franck Derrien	161
Results from the re-investigation of Henry Wellcome's 1911-14 excavations at Jebel Moya <i>Michael Brass</i>	170
Miscellaneous	
Obituary Denver Fred Wendorf, Jr. (1924-2015) R <i>omuald Schild</i>	181

(photo: Fawzi Hassan Bakhiet).

Sudan & Nubia is a peer-reviewed journal



## The Meroitic Palace and Royal City

Marc Maillot

#### Introduction

Urban sites within the Kingdom of Meroe contain a large number of palaces (Figure 1). This is the case in the capital, Meroe, with both buildings M294 and M295 in the 'royal city', and the large structure M750, close to the Amun temple.<sup>1</sup> They are also found in several religious centres such as Jebel Barkal and Naqa. Medium-sized cities in the 'Island of Meroe' such as Wad ben Naqa, el-Hassa or Muweis are also provided with palaces. Some of these palaces are of the same period, implying that Meroitic kings had several palaces, and/or that they were built for the benefit of governors to whom royal power was delegated (Maillot 2014, 788-790). Since the discovery of a palace at Muweis, we know that these structures could be built with striking similarities in their plans (Hinkel and Sievertsen 2002, 70) (Plate 1).

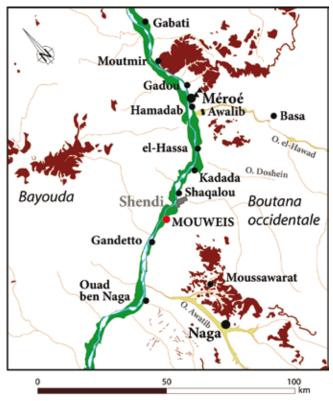


Figure 1. General map of the Meroe region.

The outline of Meroitic royal palaces is based on the classic square plan with floors arranged around a central space, storage rooms available in the ground floor and official areas on the upper floor/s (Baud 2011, 343) (Figure 2). This pattern is also found in other monumental civil buildings, as



Plate 1. General view of the Muweis palace, from the south east.

observed especially in Meroe and in Lower Nubia (such as M990 - Török 1997a, 219; Hinkel and Sievertsen 2002, 132-133, M998 - Török 1997a, 228; Hinkel and Sievertsen 2002, 140, M9502, Karanog - Woolley 1911, 11-14, Ash-Shaukan - Jacquet 1971, 122). The palace also has entrances on each of its facades, these openings being arranged in the structure according to predetermined patterns. However, this model is not uniform, and the characterization above is essentially based on three palaces, namely Wad ben Naqa, Muweis and B1500 at Jebel Barkal. Indeed, from the beginning of the Meroitic era, the emergence of this architectural pattern develops in autonomous models (for example building M995 dated at the beginning of the 2<sup>nd</sup> century BC: Hinkel and Sievertsen 2002, 134). The selected architectural solutions are standardized, but applied differently according to the function of the final building.

#### A shared architectural pattern

The similarities in plan between these buildings are numerous, and may indicate the existence of a common architectural pattern for buildings of great dimensions (40m to 65m a side: Hinkel and Sievertsen 2002, 70; Maillot 2013a, 66-71; 2014, 788-790). Jebel Barkal B1500 and those palaces at Wad ben Naqa and Muweis, all square in plan, integrate a series of rooms with common elements (Baud 2008, 56-57; Vrtal 2014a, 164-177). Among them, the most significant is the main entrance ramp leading to a large central rectangular room (lightwell or court) sometimes with a colonnade (Shinnie and Bradley 1980, 93). These features are flanked, on the left and right of the entrance, by elongated and narrow rooms which can be identified as casemates and storerooms. From the monumental entrance, one can reach an intermediate rectangular room, a sort of vestibule, placed between the central court and the entrance (Baud 2011, 343; Maillot forth. a, 287; Vrtal 2014a, 164-177).

<sup>&</sup>lt;sup>1</sup> For preliminary comments on palatial structures, see Baud 2011; Maillot 2013 a and b.

<sup>&</sup>lt;sup>2</sup> Török 1997a, 210: 'a monumental square block [...] standing to a height of c. 1.5m to 2.5m, the walls unearthed by Garstang belonged to a podium-like ground floor, the rooms of which could only be approached from above'. Also Hinkel and Sievertsen 2002, 131-132.

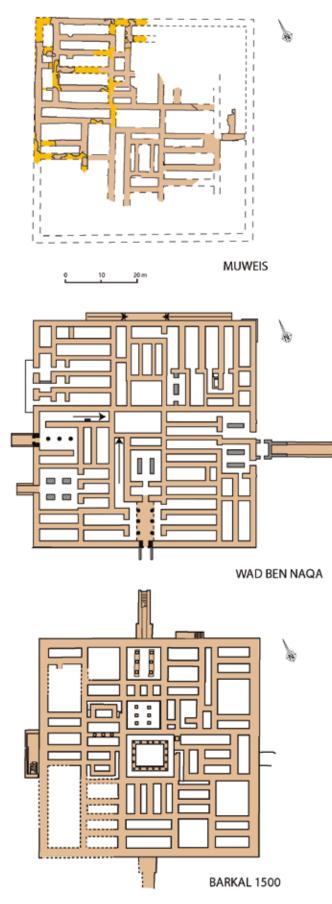


Figure 2. Comparative plans of Meroitic palaces.

At Wad ben Naqa, J. Vercoutter identified the vestibule as a sanctuary (Vercoutter 1962, 279-280, figs 9 and 10). This room with its rectangular pillars is very similar in shape and position to its counterpart in B1500, where there are six pillars aligned in two rows (Donadoni 1993, 104, 107). This room of palace B1500 was identified by S. Donadoni as a reception hall preceding the central court. The similarity between the two rooms is enhanced by the presence of a ramp on the west side, leading to the first floor. The central parts of the Wad ben Naga and Muweis palaces also have very close similarities, especially in the thickness of the masonry (Baud 2011, 343; Maillot forth. a, 285-286). The common presence of a central light well, unlike the peristyle court of the palace B1500 (a monumentalization of the central light-well), reinforces the standardization of the model. Based on these considerations, we can consider a similar floor plan for these contemporary structures (late 1<sup>st</sup> century BC / 1<sup>st</sup> century AD) (Figure 3).

This model with two or three storeys, square in plan and having entrances on each of their facades, including a monumental entrance opening onto the central range of corridor/ vestibule/central space, finds its most obvious expression with B1500 (Hinkel 1984, 247; Donadoni 1993, 104, 107). This palace is a crucial milestone in the development of the model, because of two main architectural features. The first is its central foundation platform 1.8m high, indicating the planning of an open space in the very heart of the building at the earliest stages of building construction (Barberini 2010, 169; Roccati 2014, 295). The second is the central peristyle court with two levels, implying a regular use of wood,<sup>3</sup> especially in the area between the lower portico and the upper colonnade (Barberini 2010, 170-173).

The study undertaken by S. Barberini proposed a restoration of the upper parts of the courtyard with the presence of a parapet surmounting the entablature of the lower portico and of columns supporting the upper gallery. This Hellenistic feature is, however, modulated according to local building methods, such as the crucial role played by a limebased mortar between the bases of the upper columns and the balustrade, enabling this dual colonnade level.

The presence of the foundation platform confirms the desire to raise the building, not for defensive reasons, but rather to emphasize its majesty and to isolate it from the surrounding structures (Baud 2011, 341-343; Maillot 2013b, 80). The distance separating the palace from the city centre is certainly significant, but it may be explained pragmatically by the availability of a sufficiently large vacant plot needed for such a construction, only to be found outside the core of ancient Napata (Hinkel and Sievertsen 2002, 67-70).

One can, therefore, assume that Natakamani's palace B1500 represents an archetype of palatial architecture, both in size and in plan, in which are incorporated Hellenistic and

<sup>&</sup>lt;sup>3</sup> The use of wood in this context is interesting, especially if we consider that vaults are also a well-mastered solution at the time in monumental architecture. On this matter, see for example the roof of House B in Meroe: Török 1997a, 57; Maillot forth. a, 171.

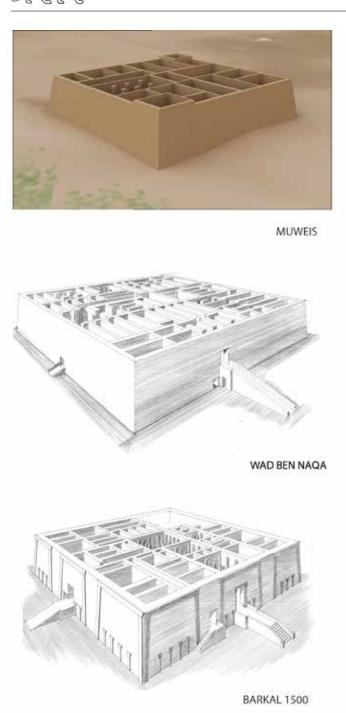


Figure 3. Comparative elevations of Meroitic palaces.

Roman elements (Barberini 2010, 170-173). It can be noted that the building was to be at the centre of a new urban complex, the main entrance on the north side opening onto a dense zone of buildings amongst which is the palace B2400<sup>4</sup> (atypical compared to the Muweis and Wad ben Naqa palaces, whose main entrances are to the south) (Plate 2). Similarities in plan with other palaces dated to the beginning of the 1<sup>st</sup>

century AD show a common pattern, adjusted according to the specific needs of the individual buildings,<sup>5</sup> as demonstrated by the innovations in B1500.

#### Casemates and cellular platforms

Another common feature of these palaces is the use of the so-called 'casemate foundation technique'. Buildings including a foundation platform are common in monumental architecture of the Meroitic period (Baud 2011, 349-352). Wad ben Naqa is one of them (with casemates adjoining several storage rooms), as are numerous structures in Meroe city, such as the palace M750 where all the rooms in the basement have no communication between them. As we saw before, B1500 in Jebel Barkal has its first functional level raised on a 1.8m high platform. This holds true for the palace of Muweis, where the palace stood on a platform built of casemate rooms, forming a raised platform at least 2m high. Above this platform was the first level, equivalent to the ground floor at Wad ben Naqa, then presumably a second level (Maillot 2014, 790; Vrtal 2014a, 164-177).

Meroitic palaces in the Shendi Reach or at Jebel Barkal show the same specificities: large dimensions (50-60m), square plan with several storeys and some of the basement rooms having no access except perhaps from above. This choice of structures built on casemate foundations (Spencer 1999), also called 'cellular platforms' (Arnold 2003, 49-50) is not a model which can be only attributed to Hellenistic or Roman periods.

This building style is particularly well attested in the Egyptian Delta since the beginning of the New Kingdom at palaces in Tell el-Daba (Bietak 2005, figs 15 and 16) and Deir el-Ballas (Lacovara 1997, fig. 1.6). While the origin of this architecture style remains unclear, a Hyksos - and thus Levantine (Aurenche 1981, 206-209; Oren 1984, 37-56) influence is regarded as the most likely contender, the earliest structures at Tell el-Daba belonging to the end of the Hyksos period - to the 17th Dynasty. This type of construction is often considered particularly widespread in the Late Period, at which time it is found very regularly in monumental installations, especially on sites of the Delta (Marouard 2010, 381-382). These buildings, particularly large and composed of dozens of casemate foundations (Spencer 1999), are often equipped with a sloping ramp which is found leading up to the main entrance on the central perhaps 'processional' axis, but especially designed for room distribution on the first floor.

The distribution of casemates is usually symmetrical on each side of the central axis, and the organization of these spaces provides a relatively accurate projection of the room organization on the first floor (Leclère 2008, 660-668). This

<sup>&</sup>lt;sup>4</sup> Roccati 2008, 251; 2014, 296. However, the identification of the main entrance has to be taken with caution, considering recent excavations: E. Ciampini, communication to the Nubian Studies 2014. Further comments on the matter will be presented in a forthcoming paper, concerning the materials and techniques used in Muweis palace: see Maillot forth. b.

<sup>&</sup>lt;sup>5</sup> For example, the replacement of the peristyle court by a central lightwell in several buildings is meaningful, as well as the orientation of the store rooms in ground floor plans. Even if the store rooms can be situated in the same room cluster in Muweis and Wad ben Naqa, they are not necessarily oriented in the same way, probably for pragmatic reasons: see Maillot forth. b.




Plate 2. General view of B1500 and B2400 in Jebel Barkal (after Baud 2010, fig. 110).

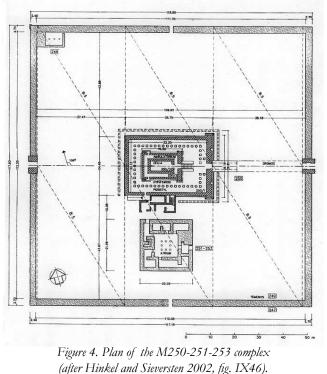
pattern can also be found throughout Egyptian territory,<sup>6</sup> for example in Kôm el-Ahmar or Qasr 'Allam (Smoláriková 2008, 101-122; Colin 2011, 47-84). Among these structures, some buildings were particularly massive, and their main feature was an elevated platform. This kind of construction was already used in earlier times, especially for palatial buildings (Jánosi 1996, 93-98; Lacovara 1996, 139-147; Kemp 1977, 71-82), but this solution seems to become widespread among common housing,<sup>7</sup> especially during the Graeco-Roman period.<sup>8</sup>

#### The temple/palace relationship

Although it is important to consider these palatial structures individually, they cannot be understood outside their urban context. It is essential to place them with regard to their connection with the temple, this relationship conditioning the very core of the city. A royal city is above all characterized by the presence of a main temple, usually dedicated to Amun, and possibly with smaller shrines, and the presence of one or more palaces as in Jebel Barkal or Meroe (Welsby 1996, 148-151). Some have a distinct residential character, others a mainly ceremonial function, and reflect the centralised management of resources. In addition, palace buildings are erected according to the strong connection desired between them and the temple (Bonnet 1994, 41-48; Török 2002, 19-34), highlighting the close relationship between the house of god and of the king (Török 1997b, 518). Temples and palaces are connected by processional avenues (Muweis, M750/M260, M251-253, M950/M920, B1200/B800 in Jebel Barkal etc.) sometimes embellished with statues of rams, following the model of Pharaonic cities (Bonnet 1994, 41-48; Kendall 1991, 302-313).

If one follows the Pharaonic model, the Meroitic palace can be understood according to two functional models: the ceremonial palace, usually placed to the right of the Amun temple's entrance (on the 'starboard side': O'Connor 1989, 84-85), stressing the symbolic union of god and the king, or the administrative residence, with storage rooms and

large living areas. Even if this binary scheme could be applied to M251 in Meroe (Török 1997a, 114; Hinkel and Sievertsen 2002, 99-100) (Figures 4 and 5) - situated in the temenos of the temple and directly connected to it - the actual state of the documentation only allows us to presume that most of



the buildings that we call 'palaces' could have housed both ceremonial and administrative functions.

In any case, the palace is often positioned perpendicular to the temples (Kendall 1991, 302-313), as observed in Meroe with the palace M750 and Temple M260 (Török 1997a, 182; Hinkel and Sievertsen 2002, 123; Grzymski 2005, 52) (Fig-

<sup>&</sup>lt;sup>6</sup>Traunecker 1987, 147-154, figs 2 and 3; Redford 1994, 1-10, pl. CXVI. In Bahariya oasis at Qasr 'Allam, of the 25<sup>th</sup> Dynasty: Pantallacci and Denoix 2007, 315-317, fig. 34. We can also mention, in Middle Egypt, Hermopolis Magna: Bailey 1991, pl. 30b and 28-29; Müller 2010, 238-239.

<sup>&</sup>lt;sup>7</sup> Herbich and Spencer 2006, 17; Forstner-Müller *et al.* 2007, 100, fig. 4; Hartung and Ballet 2003, 211-219, pls 38, 39 and 42.

<sup>&</sup>lt;sup>8</sup> Wilson 1982, 5-9, pls III, VIII and IX; Mumford 2002; Hartung and Ballet 2003, 217-219, pls 38c and 39a.



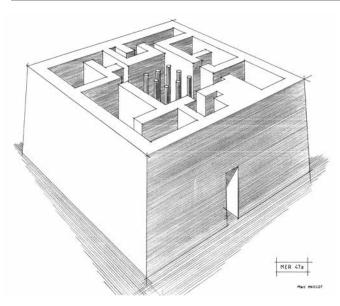


Figure 5. Elevation of M251-253.

ure 6). This is proof of theological determinants of urban architecture, or more precisely on the urban network (Török 1992, 16-17). The position of the royal residence, facing the processional avenue and on the 'starboard' side, according to Egyptian tradition confirms the process.

This holds true for the site of Muweis (Baud 2014, 765), where a potential processional way is expected close to a side temple or shrine (Temple J). Temple J may formerly have flanked, with other similar buildings,<sup>9</sup> a processional way

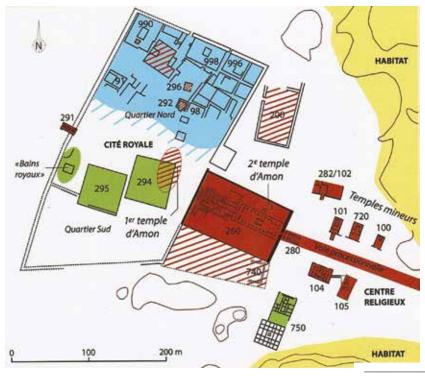


Figure 6. Detail of the city centre at Meroe (after Baud 2010, fig. 57).

leading to a main temple.<sup>10</sup> One can expect, considering other examples in the region, the presence of a kiosk and several stone bases for ram statues (Baud 2014, 775 and pl. 10). The discovery of several fragments of stone bearing ram curls in the area, confirms our hypothesis (Plate 3).



Plate 3. Fragment of a ram curl, sandstone (Muweis, Temple J, J014-02).

Considering the similar orientation shared by a monumental complex (Figure 7) identified by magnetometry/ excavations in the city centre and the royal palace (28.5° north), the assumed avenue connecting the two structures is certainly the main axis of the city in the 1<sup>st</sup> century AD (Baud 2014, 781). This avenue passed in front of the northern facade of the palace, according to the Pharaonic model mentioned above, on the starboard side. It is, therefore, not surprising that a ramp was identified on the northern facade

of the Muweis palace, leading directly from the outside to the first floor (Maillot 2014, 785-786 and pl. 1; forth. b).

If this whole group in the city centre is connected to the palace by a processional way, this is one example of the vast construction program initiated at the turn of the 1<sup>st</sup> century AD (Baud 2014, 769).<sup>11</sup> This resulting city centre, considering the quality of the buildings, modeled Muweis as a royal city (Baud 2014, 771), integrated into a regional network (Maillot 2014, 793). The famous *'chaîne des installations étatiques'* (Lenoble 2009, 59-66), on the right bank of the Nile would then be verified (Török 2002, 19-20).

The temple/palace relationship can also be enhanced by the presence of independent storage buildings as M740 in Meroe located in the temenos of the temple and contemporary with palace M750 (Török 1997b, 518). The circular structure situated in *kom* F at Wad ben Naqa may have had a similar function, given the presence

<sup>10</sup> Baud 2014, 773. Clearly visible on the magnetic survey, see fig. 6.
<sup>11</sup> Also in Naqa, Meroe and Wad ben Naqa; to the north, Jebel Barkal and Amara East; see Eide *et al.* 1998, 896-904; Török 2002, 226-227. One can add the data at Dangeil in the Amun temple, see Anderson and Salah Mohamed Ahmed 2007, 31-32. The blocks from a temple in Sai also confirm this policy in Lower Nubia, see Francigny 2011, 404 fn.1; forth.

<sup>&</sup>lt;sup>9</sup> Baud 2010, 216; 2014, 771, 781. Another sondage is showing a similar orientation to Temple J (39°).

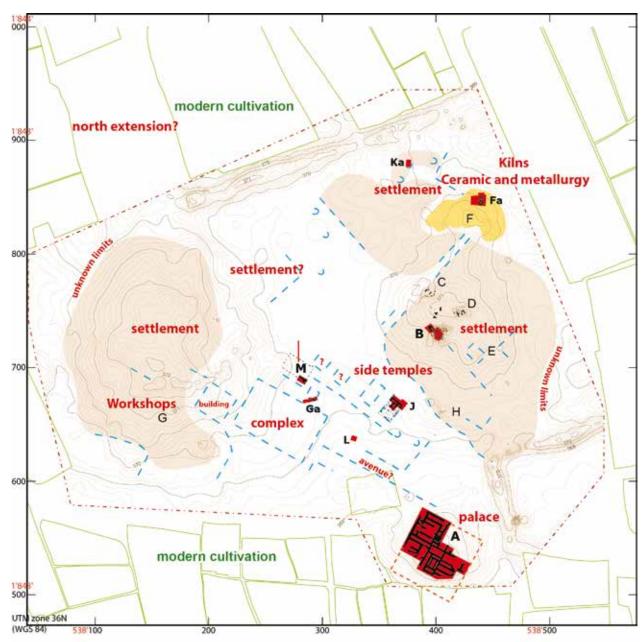


Figure 7. General plan of Muweis.

of a series of elongated and narrow rooms adjacent to the *kom* (Nur 1962, 76; Vercoutter 1962, 275; Vrtal 2014b, 152-163).

It is likely that this kind of structure is present in all royal cities, although they are not always well preserved. Indeed, the presence of an independent storage building in Meroitic towns, near a temple and a palace, is significant as it reflects a particular ideological economic policy, where the storage building is a key element in managing the resources of the kingdom, alongside the palatial stores (Török 2010, 165-166). However, this idea has to be treated with caution, in light of the presence of important storage facilities in non-royal contexts (Jacquet 1971).

#### Conclusion

To conclude, we can sum up in the following manner. Numerous Meroitic palaces are contemporary or close in date, and are designed to a common outline, or at the very least with common architectural patterns being present. These architectural patterns can be adapted in a very local way, according to the needs of the structure, as we can observe with the monumentalization of the central lightwell with the peristyle court in Natakamani's palace at Jebel Barkal. The regular presence of the central space combined with the use of the elevated platform, usually divided into casemates, indicates that there was a desire to standardise Meroitic palace plans, at least in the early stages of the building construction. This standardised model has striking comparisons in contemporary Egypt, where the model is widespread in monumental buildings. The analogy with Egypt is also pertinent considering the very urban network, and especially the relationship between the main temple, the palace and the individual storage buildings.

In fact, in the present state of documentation, we are



considering a modular functional pattern, where the concept of the palace is strictly enforced in the major state centres (B1500), and followed broadly in major provincial centres (Muweis). The palace is a kind of multi-tasking entity that can both be the scene of ritual ceremonies (M251-253, mentioned here as a ceremonial palace, even if it can be considered architecturally as an adjunct to the temple complex), and include residential and storage uses. However, this is applicable only when we can identify common planimetric features. As it stands, it is only possible for the period between the 1<sup>st</sup> century BC and the 1st century AD (Maillot forth. a, 530). These observations are only a first step towards a better understanding of Kushite palatial architecture, and many avenues remain to be explored. For example, a potential connection between major palaces, temples and waters sanctuaries such as the double-basin complex B2200 in Jebel Barkal, connected to Natakamani's palace B1500 (Sordi 2010, 181-186 and fig. 2-4; Ciampini and Bakowska-Czerner 2014, 695) is currently under investigation. Recent excavations such as those at Muweis and el-Hassa constitute, therefore, an opportunity to bring new archaeological data and enable a better understanding of urban Meroitic sites.

#### Bibliography

- Anderson, J. and Salah Mohamed Ahmed 2007. "The "Throne Room" and Dais in the Amun Temple at Dangeil, Nile State Sudan', in B. Gratien (ed.), Mélanges offerts à Francis Geus. Cahiers de Recherches de l'Institut de Papyrologie et Égyptologie de Lille 26, 29-39.
- Anderson, J. R. and D. A. Welsby (eds) 2014. The Fourth Cataract and Beyond. Proceedings of the 12<sup>th</sup> International Conference for Nubian Studies. Leuven–Paris–Walpole, MA.

Arnold, D. 2003. The Encyclopedia of Ancient Egyptian Architecture. London.

- Aurenche, O. 1981. La maison orientale. L'architecture du Proche-Orient ancien des origines au milieu du quatrième millénaire. Paris.
- Bailey, D. M. 1991. Excavations at el-Ashmunein IV. Hermopolis Magna: Buildings of the Roman Period. London.
- Barberini, S. 2010. 'Gebel Barkal (season 1998): Reconstruction of the courtyard in B1500', in Godlewski and Łajtar (eds), 169-180.
- Baud, M. 2008. "The Meroitic Royal City of Muweis: first steps into an urban settlement of riverine Upper Nubia', Sudan & Nubia 12, 52-63.
- Baud, M. 2010. 'Méroé, un monde urbain', in M. Baud (ed.), Méroé, un empire sur le Nil. Paris-Milan, 211-224.
- Baud, M. 2011. 'Premières données sur le palais royal de Mouweis', in V. Rondot, F. Alpi and F. Villeneuve (eds), *Hommages Lenoble*. Paris, 339-357.
- Baud, M. 2014. 'Downtown Muweis A Progress Report (2007-2011)', in Anderson and Welsby (eds), 763-783.
- Bietak, M. 2005. 'Neue Paläste aus der 18. Dynastie', in P. Jánosi (ed.), Structure and Significance: Thoughts on Ancient Egyptian Architecture. Vienna, 131-168.
- Bonnet, C. 1994. 'Palais et temples dans la topographie urbaine. Les exemples du Bassin de Kerma', Revue d'Égyptologie 45, 41-48.
- Ciampini, E. and G. Bakowska-Czerner 2014. 'Meroitic Kingship and Water: The Case of Napata (B2200)', in Anderson and Welsby (eds), 695-702.
- Colin, F. 2011. 'Le Domaine d'Amon à Bahariya de la XVIII<sup>e</sup> à la XXVI<sup>e</sup> dynastie : l'apport des fouilles de Qasr 'Allam'', in D. Devauchelle (ed.), La XXVI dynastie, continuités et ruptures. Actes du Colloque international, Université Charles-de-Gaulle – Lille 3 26-27 novembre 2004. Lille, 47-84.

- Donadoni, S. 1993. 'Excavation of University of Rome at Natakamani Palace (Jebel Barkal)', *Kush* 16, 101-115.
- Eide, T., T. Hägg, R. H. Pierce and L. Török (eds) 1998. Fontes Historiae Nubiorum. Textual Sources for the History of the Middle Nile Region between the Eighth Century BC and the Sixth Century AD. Vol. III: From the First to Sixth Century AD. Bergen.
- Forstner-Müller, I., T. Herbich, W. Muller, C. Schweitzer and M. Weissl 2007. 'Geophysical Survey 2007 at Tell el-Dab'a', *Egypt* and the Levant XVII, 97-106.
- Francigny, V. 2011. 'Le prince Arakakhataror', in V. Rondot, F. Alpi and F. Villeneuve (eds), *Hommages Lenoble*. Paris, 403-411.
- Francigny, V. forth. 'The Meroitic temple at Saï Island', in 11th International Conference for Meroitic Studies. Vienna, September 2008.
- Godlewski, W. and A. Łatjar (eds) 2010. Between the Cataracts. Proceedings of the 11<sup>th</sup> Conference for Nubian Studies, Warsaw University, 27 August – 2 September 2006. PAM Supplement Series 2/1. Warsaw.
- Grzymski, K. 2005. 'Meroe, the Capital of Kush: Old Problems and New Discoveries', Sudan & Nubia 9, 47-58.
- Hartung, H. and P. Ballet 2003. 'Tell el-Fara'in Bouto', Mitteilungen des deutschen archäologischen Instituts Kairo 59, 199-267.
- Herbich, T. and A. J. Spencer 2006. 'Geophysical Survey at Tell el-Balamun', *Egyptian Archaeology* 29, 16-19.
- Hinkel, F. W. 1984. 'Gedanken und Bemerkungen zum Thema ''Meroitische Architektur'' ', Meroitica 7, 290-309.
- Hinkel, F. W. and U. Sievertsen 2002. Die Royal City von Meroe und die repr
  üsentative Profanarchitektur in Kusch. The Archaeological Map of the Sudan. Suppl. 4. Berlin.
- Jacquet, J. 1971. 'Remarques sur l'architecture domestique à l'époque méroïtique : documents recueillis sur les fouilles d'Ash-Shaukan', Beiträge zur ägyptischen Bauforschung und Altertumskunde 12, 121-131.
- Jánosi, P. 1996. 'Die Fundamentplattform eines Palast(?) der späten Hyksoszeit in Ezbet Helmi (Tell el-Dab'a)', in M. Bietak (ed.), Haus und Palast im Alten Ägypten.Internationales Symposium 8 bis 11. April in Kairo. Vienna, 93-98.
- Kemp, B. J. 1977. 'Building of Amenophis III at Kôm el Abd', Journal of Egyptian Archaeology 63, 71-82.
- Kendall, T. 1991. "The Napatan Palace at Gebel Barkal, a first look at B1200', in W. V. Davies (ed.), Egypt and Africa: Nubia from Prehistory to Islam. London, 302-313.
- Lacovara, P. 1996. 'Deir-el Ballas and New Kingdom Royal Cities', in M. Bietak (ed.), *Haus und Palast im Alten Ägypten. Internationales Symposium* 8 bis 11. April in Kairo. Vienna, 139-147.
- Lacovara, P. 1997. The New Kingdom Royal City. London-New York.
- Leclère, F. 2008. Les villes de Basse Égypte au I<sup>er</sup> millénaire av. J.-C. IFAO Bibliothèque d'étude 144, Cairo.
- Lenoble, P. 2009. 'Une carte des derniers siècles de Méroé. Sites préchrétiens autour de l'ancienne capitale, entre Wad Ben Naga et Gabati', *Kush* 19, 59-66.
- Maillot, M. 2013a. 'Les palais de Méroé, relais du pouvoir', Dossiers pour la science 80. Paris, 66-71.
- Maillot, M. 2013b. "The Palace of Muweis in the Shendi Reach: A case study', *Nehet* 2, 69-84.
- Maillot, M. 2014. 'The palace of Muweis in the Shendi Reach, a comparative approach', in Anderson and Welsby (eds), 783-795.
- Maillot, M. forth. a. *Palais et grandes demeures du royaume de Méroé, les relais du pouvoir central.* University of Paris IV-Sorbonne. PhD. Paris.
- Maillot, M. forth. b. "The Palace of Muweis and the Early Meroitic Levels: Contribution of the technological analysis to the architectural study", *Dotamo* 3.
- Marouard, G. 2010. Archéologie, architecture et images de la maison urbaine d'époque hellénistique et romaine dans la chôra égyptienne. PhD, University of Poitiers.
- Müller, W. 2010. 'Urbanism in Graeco-Roman Egypt', in M. Bietak, E. Czerny and I. Forstner-Müller (eds), *Cities and Urbanism in Ancient*

Egypt. Papers from a Workshop in November 2006 at the Austrian Academy of Sciences. Vienna, 217-256.

- Mumford, G. D. 2002. 'Reconstructing the ancient settlement at Tell Tebilla', Bulletin of the American Research Center in Egypt 182, 18-23.
- Nur, S. E. 1962. 'The Circular Brick Building at Wad Ben Naga', Chroniques d'Égypte 37, 76-77.
- O'Connor, D. 1989. 'City and Palace in New Kingdom Egypt', *Cahier de Recherches de l'Institut de Papyrologie de Lille* 11, 73-87.
- Oren, E. 1984. 'Governor's residencies in Canaan under the New Kingdom: A case study of Egyptian Administration', *Journal of the Society for the Study of Egyptian Antiquities* 14/2, 37-56.
- Pantalacci, L. and S. Denoix 2007. "Travaux de l'Institut Français d'Archéologie Orientale en 2005-2006: § E-3 Bahariya', Bulletin de l'Institut Français d'Archéologie Orientale107, 313-318.
- Redford, D. 1994. The Akhenaten Temple Project volume 3: The Excavations of Kôm el-Ahmar and environs. Toronto.
- Roccati, A. 2008. "The Italian Archaeological Expedition to Jebel Barkal/Napata', in Godlewski and Łatjar (eds), 249-261.
- Roccati, A. 2014. 'B2400, A new page in Meroitic Architecture', in A. Lohwasser and P. Wolf (eds), *Ein Forscherlebenzwischen den Welten. Zum 80. Geburtstag von Steffen Wenig.* Der antike Sudan – MittSAG Sonderheft 2014 (Festschrift Wenig), 293-298.
- Shinnie, P. L. and R. Bradley 1980. The Capital of Kush I: Meroe excavations 1965-1972. Meroitica 4, Berlin.
- Smoláriková, K. 2008. Saite Forts in Egypt, Political-Military History of the Saite Dynasty. Prague.
- Sordi, M. N. 2010. 'Gebel Barkal: New Excavation in B2200', in Godlewski and Łatjar (eds), 181-187.
- Spencer, A. J. 1999. 'Casemate Foundations Once Again', in A. Leahy and J. Tait (eds), *Studies on Ancient Egypt in Honour of H. S. Smith.* Egypt Exploration Society Occasional Publications 13, 295-300.
- Török, L. 1992. 'Ambulatory Kingship and Settlement History. A Study on the Contribution of Archaeology to Meroitic History', in C. Bonnet (ed.), *Études Nubiennes*, vol. I. Geneva, 111-126.
- Török, L. 1997a. Meroe City, an Ancient African Capital. John Garstang's excavations in the Sudan. London.
- Török, L. 1997b. The Kingdom of Kush: Handbook of the Napatan-Meroitic Civilization. Leiden-New York.
- Török, L. 2002. The Image of the Ordered World in Ancient Nubian Art. The Construction of the Kushite Mind, 800 BC-300 AD. Leiden– Boston–Köln.
- Török, L. 2010. 'La royauté méroïtique', in M. Baud (ed.), Méroé, un empire sur le Nil. Paris-Milan, 165-172.
- Traunecker, C. 1987. 'Les temples hauts de Basse Époque : un aspect du fonctionnement économique des temples', *Revue d'Egyptologie* 38, 147-162.
- Vercoutter, J. 1962. 'Un palais des candaces contemporain d'Auguste. Fouilles à Wad ben Naqa (1958-1960)', *Syria* 39, 263-299.
- Vrtal, V. 2014a. "The palace of Queen Amanishakheto', in P. Onderka and V. Vrtal (eds), Nubia, a land on the Crossroads of Cultures, Wad Ben Naga 2014. Prague, 164-177.
- Vrtal, V. 2014b. 'The Circular Building (WBN50)', in P. Onderka and V. Vrtal (eds), Nubia, A land on the Crossroads of Cultures, Wad Ben Naga 2014. Prague, 152-163.
- Welsby, D. A. 1996. The Kingdom of Kush: The Napatan and Meroitic Empires. London.
- Wilson, K. L. 1982. Cities of the Delta II: Mendes. Preliminary Report on the 1979 and 1980 Seasons. Malibu.
- Woolley, C. L. 1911. Karanog: The Town. Philadelphia.



## The West Bank Survey from Faras to Gemai 1. Sites of Early Nubian, Middle Nubian and Pharaonic Age

by H.-Å. Nordström London, 2014

xviii + 178 pages, 29 tables, 33 plates, 74 figures ISBN 978 1 901169 195

This volume completes the three-volume series devoted to the results of the survey and excavations conducted by the Sudan Antiquities Service between 1960 and 1963 during the UNESCO-sponsored Campaign to Save the Monuments of Nubia. The author reports in detail on the Pharaonic and earlier sites, the excavation of many of which he personally directed. Also heavily involved in the publication of the Scandinavian Joint Expedition's work on the opposite bank, he is ideally placed to provide a synthesis of the evidence for human activity in this part of the Nile Valley, now largely inundated.

Retail price £35. Available to members at the discounted price of £30 (p&p UK £4.90, overseas, Europe £9, Worldwide £15)

#### THE WEST BANK SURVEY FROM FARAS TO GEMAI



#### SITES OF EARLY NUBIAN, MIDDLE NUBIAN AND PHARAONIC AGE

Hans-Ake Nordström

### Gabati


A Meroitic, Post-Meroitic and Medieval Cemetery in Central Sudan. Vol. 2: The Physical Anthropology

by Margaret A. Judd, with a contribution by David N. Edwards London 2012


xii + 208 pages, 110 tables, 15 figures, 66 maps, 73 colour plates ISBN 978 1 901169 19 7

The cemetery at Gabati, dating from the Meroitic, post-Meroitic and Christian periods was excavated in advance of road construction in 1994-5, the detailed report being published by SARS in 1998. This complementary volume provides an in-depth analysis of the human remains. A final chapter, a contribution from David Edwards, the field director of the project, in conjunction with Judd, assesses the archaeological results in light of continuing research in the region over the last decade and more.

Retail price £33. Available to members at the discount price of £29. (p&p UK £4.90, overseas - Europe £9, rest of world £15)



Please order these books from the Honorary Secretary at the Society's address or via the website http://www.sudarchrs.org.uk/resources/publications/



Members of the University of Ghana Expedition to Sudan. John Alexander (centre), James Anquandah (left), Tony Bonner (right) (photo: SARS Alexander Archive, ALE P003.05).



The Debeira West excavation team 1964 with amongst others, Peter and Margaret Shinnie, John Alexander, John Anquandah and Tony Bonner (photo: SARS Alexander Archive, ALE P003.04).

THE SUDAN ARCHAEOLOGICAL RESEARCH SOCIETY

**ISSN NUMBER 1369-5770**