SUDAN & NUBIA

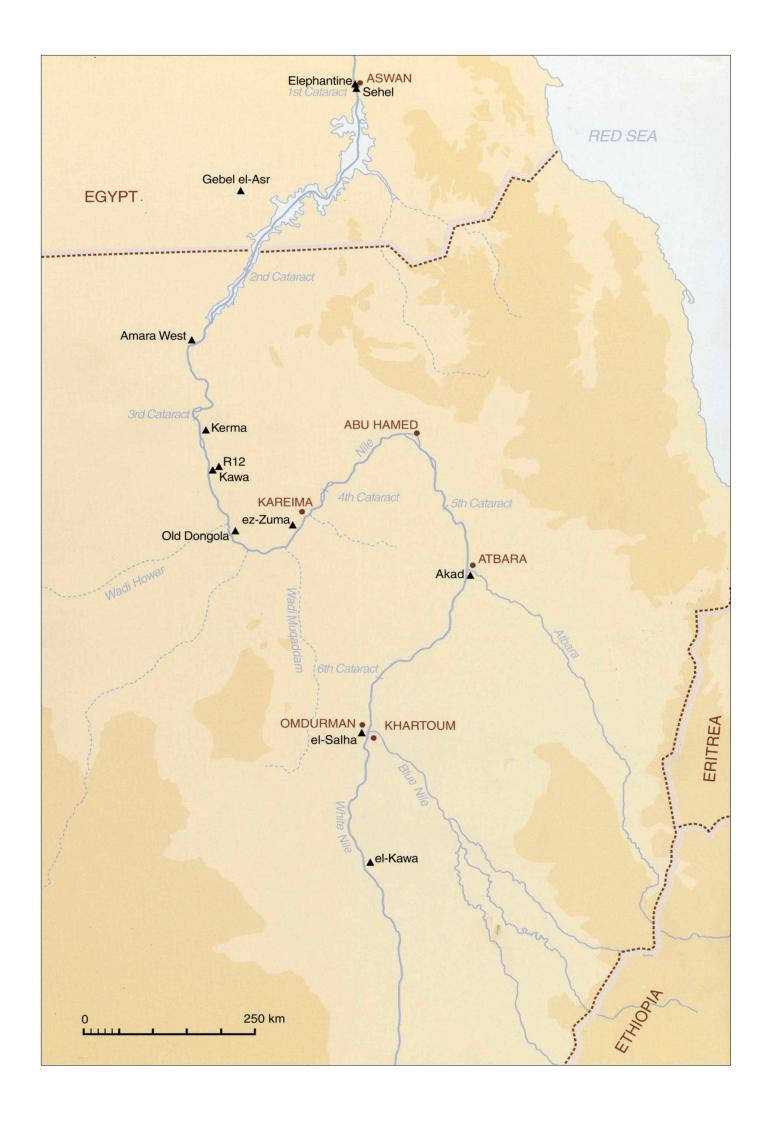
The Sudan Archaeological Research Society



Bulletin No. 6

2002





SUDAN & NUBIA

The Sudan Archaeological Research Society



Bulletin No. 6

2002

73

Contents

-		•			
In	tro	าสา	IIC	t10	111

Vivian Davies	
VIVIAII DAVIES	

Reports

The Second Excavation Season at R12, a Late Neolithic	2
Cemetery in the Northern Dongola Reach	
Sandro Salvatori and Donatella Usai	

Ceramic Traditions and Cultural Territories:	
the "Nubian Group" in Prehistory	
Maria Carmela Gatto	

Nubians on Elephantine Island	2 0
Dietrich Raue	

Survey at Chephren's Quarry, Gebel el-Asr,	25
Lower Nubia: 2002	

Per Storemyr, Elizabeth Bloxam, Tom Heldal and Abdo	u Salem
---	---------

The 2001-2002 Season of Excavation at Kerma:

a summary	
Charles Bonnet	
Publishing Amara West: a progress report	3

Publishing Amara West: a progress report	31
Patricia Spencer	
The Kushite Town and Cemetery at Kawa	

the 2001-2002 season			
Survey and excavations			32
Derek A. Welsby			

Stabilisation and Investigation of the Wall Paintings	38
Claire Heywood	
Does Aten Live On in Kawa (Kówwa)?	42

Does Aten Live On in Kawa (Kowwa)?	42
Herman Bell and Muhammad Jalal Hashim	
Preliminary Report on Rescue Excavations at Akad	47
Mohamed Faroug A. Ali	

Monamed Latoug 11.1 m	
Eastern Desert Ware, a first introduction	53
Hans Barnard	
Old Nubian Hayess of Sahal Jaland	50

Old Nubian Houses of Sehel Island		
Ossama A. W. Abdel Meguid		
Archaeological Discoveries along the East Bank	64	

Archaeological Discoveries along the East Bank	64
of the White Nile, 1997-2000	
Khider Adam Eisa	

The Is.I.A.O. el-Salha Archaeological Project	67
Donatella Usai and Sandro Salvatori	

Survey and Excavations between Old Dongola and ez-Zuma

Bogdan Zurawski

Miscellaneous 86

Front Cover: An apostle from the mural in the chapel at Banganarti containing the king's portrait.

Introduction

Vivian Davies

At the time of writing (mid-September 2002), the 10th International Conference for Nubian Studies has just finished, generously hosted by colleagues in the Università di Roma "La Sapienza". The large number of papers delivered shows how rapidly the subject of Middle Nile studies is growing, with significant advances in knowledge achieved since the last conference held in Boston four years ago, an encouraging state of affairs, to which the content of this present volume bears further witness. There was, however, one hugely important issue which overshadowed the event: the looming crisis of the new dam at the Fourth Cataract.

As reported by the Sudanese delegation, preparatory work for the dam has now begun and actual building will start in two years. It is expected to take a further seven years to complete. In an unwelcome echo of the Aswan High Dam scheme, the reservoir created will flood over 170km of the Nile Valley between the Fourth Cataract and Abu Hamed, enveloping, as we now know from preliminary surveys, thousands of archaeological sites - artefact scatters, settlements, cemeteries and rock-drawings dating from the Palaeolithic to the Islamic Periods. Very little is known about these sites; for the most part only that they exist. Our Sudanese colleagues are urgently appealing for assistance, so that as much as possible of the record may be investigated and documented before the area is lost to knowledge for ever. In response, SARS is this winter launching a campaign of rescue excavation in a region which we recently surveyed (see Sudan & Nubia 4 [2000], 51-7), but an extensive international effort will be required if any serious impact is to be made. Our next international colloquium, to be held at the British Museum on 8 May 2003, will focus on the dam emergency. All colleagues with an interest in helping are invited to attend.

30

Eastern Desert Ware, a first introduction

Hans Barnard

Eastern Desert Ware (EDW) refers to a recently identified corpus of small, hand-made vessels with a remarkable surface treatment, dating from the 4th-5th centuries AD.¹ Sherds of this type have been found in the Eastern Desert, between the Nile and the Red Sea, in southern Egypt and northern Sudan (Figure 1). It is assumed that these vessels were produced and used by the indigenous inhabitants of the desert at the time. In order to test this hypothesis and to learn more about these desert dwellers, a research project was started in January 2002 to extract as much information from this pottery as possible.² An outline of this project will be presented here, followed by a request for the co-operation of colleagues working in the area.

Background of the project

Since December 1994 excavations have taken place in Berenike, the most important harbour on the Egyptian Red Sea coast in Graeco-Roman times (Sidebotham 1995, 5-8; Figure 1).³ Layers from the 4th-5th centuries AD in this settlement, inhabited from about 275 BC until the 6th century AD, show a significant rise in ovicaprid bones combined with a drop in fish remains and commodities from the Nile Valley. The most likely explanation for this is that during this period another, more desert-oriented group had joined the multiethnic population of Berenike (Sidebotham and Wendrich 1999, 452-453). This explanation is supported by contemporary historical sources, like Procopius and Olympiodorus

¹ I would like to thank Steve A. Rosen, Roberta S. Tomber and Willeke Z. Wendrich for their comments on earlier, much longer versions of this article.

(Sidebotham 1995, 8-10; Updegraff 1988; Eide *et al.* 1998). Even though this group has been tentatively linked with a corpus of pottery its identity has so far escaped definition (Sidebotham and Wendrich 1996, 17; 2001, 256-267, Abb. 14).

Next to three large, more or less distinct groups of pottery (from the Nile Valley, the Mediterranean and India) Berenike has yielded a heterogeneous group of sherds, mostly of hand-made vessels, of unknown origin. A portion of these sherds shows striking similarities (in vessel forms, decorative motifs and technological features) to some of the sherds from other sites in the Eastern Desert and Lower Nubia (Rose 1995, 41-43). The most comprehensive description of the type derives from the excavation of the 4th-5th century AD cemeteries in Wadi Qitna and Kalabsha South (Strouhal 1984, 157-177, 195-200; Tables 31-34; Plates 66-70). Comparable sherds, always among much larger quantities of wheel-thrown Egyptian or post-Meroitic sherds, have also been found in Kalabsha North (Ricke 1967, 46-70, Tafel 23-28), Sayala (Badawi 1976, 29-31, Abb. 12, Fig. 2; Kromer 1967, 19, 34, 96-99, Tafel 2, 32-2, 34-3, 37-5), Wadi al-Arab (Emery and Kirwan 1935, 108-122), Qasr Ibrim (P. J. Rose, pers. comm.) and, much further south in the Nile Valley, at Kurgus (R. F. Friedman and G. Pyke, pers. comm.). Places in the Eastern Desert where similar sherds have been found include a number of tombs scattered in the Wadi Alaqi area, most notably in Wadi Elei and Wadi al-Ku (Sadr et al. 1995, 210-22, Figs 10-11 and 25); several sites with an unknown function in the vicinity of Berenike: Hitan Rayan (Sidebotham, in preparation), Shenshef (Tomber 1998, 170; 1999, 152, Figure 5-15/75) and Qaria Mustafa 'Amr (Sidebotham, Barnard and Pyke (forth.)); sites associated with the beryl mines in the Mons Smaragdus area: Sikait (S.E. Sidebotham, pers. comm.), Gebel Zabara (I. M. E. Shaw, pers. comm.) and Kab Marfu'a (Sidebotham, Barnard and Pintozzi (forth.)); and, again much farther to the south, Tabot (Magid et al. 1995, 165-170, Plate V). Based upon the study of the sherds associated with them, and in some cases on C14 analysis of associated finds (Sadr et al. 1995, 227), their production seems limited to the 4th-5th centuries AD, with possible precursors as early as the 2nd century AD.

Given the distribution of this ware and its similar physical characteristics, usually with a very sandy fabric without much organic temper (see below), it has been labelled Eastern Desert Ware (EDW). Because of the current lack of archaeological data and the confusing labelling in the historical sources the people that must have produced and used EDW are prudently labelled Eastern Desert Dwellers. They are supposed to have lived a nomadic life, much like their present-

² This research group consists of W. Z. Wendrich (University of California in Los Angeles, USA), R. S. Tomber (University of Southampton, UK), Dr. P. J. Rose (University of Cambridge, UK), Anwar Osman and R. H. Pierce (both University of Bergen, Norway), E. Strouhal (Charles University, Czech Republic), J. van der Vliet (Leiden University, the Netherlands) and myself. Additional scientific support is provided by S. E. Sidebotham (University of Delaware, USA), J. Bintliff and J. F. Borghouts (both Leiden University, the Netherlands), S. T. Smith (University of California Santa Barbara, USA), S. A. Rosen (Ben-Gurion University, Israel) and K. A. Willemse (University of Rotterdam, the Netherlands).

³ The Berenike Project, co-directed by Sidebotham and Wendrich (first Leiden University, the Netherlands, now University of California in Los Angeles, USA), did research in the area between 1994 and 2002. The excavation reports are published by the Research School CNWS in Leiden. More popular information is available at http://www.archbase.com/berenike/. It is the Berenike Project, especially its pottery specialist R. S. Tomber and co-director W. Z. Wendrich, that has made most of the material presented here accessible to me and has stimulated me to undertake this research.

⁴ Some of the sherds from Bir Abraq may also belong to this corpus. They have been tentatively indentified as representing the Pan-Grave culture (Sadr 1994, 9) but their appearance, as judged from drawings, and especially their occurance in association with Graeco-Roman remains renders an interpretation as EDW also possible.



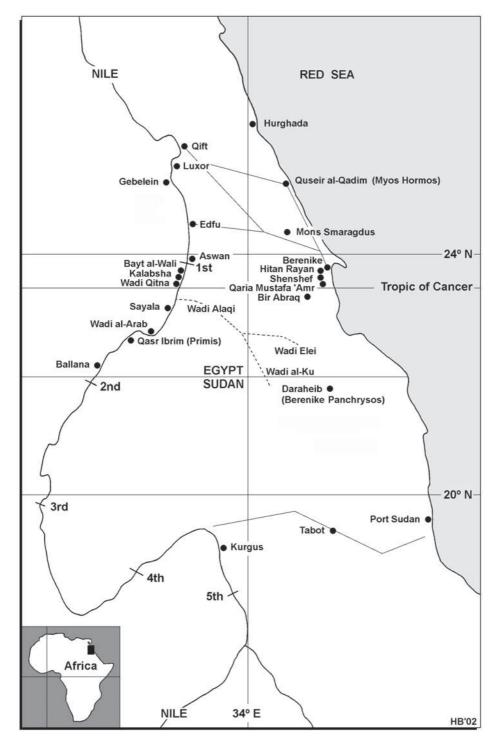


Figure 1. Map of the Eastern Desert, between the Nile and the Red Sea, showing the locations where EDW has been described.

day counterparts,⁵ roaming the region that is outlined by the sites in which EDW has been found. In places where outsiders provided an infrastructure allowing them to settle, probably assisting the newcomers in some way, sherds could accumulate and are now found in small quantities among pottery produced elsewhere. Other places of accumulation

are graves and several of these, both in the Nile Valley and in the desert, have yielded EDW (Ricke 1967; Badawi 1976; Strouhal 1984; Sadr *et al.* 1995). The cemeteries in Sayala were close to several desert settlements, which were considered to have been temporary villages of nomads helping with the harvest in the Nile Valley (Ricke 1967, 33-35). Now that more, very similar settlements have been found far from the Nile Valley this interpretation seems less certain (Sidebotham, Barnard and Pyke [forth.]).

In Berenike the suitability of the site for the production

⁵ Most of the supposed region of the ancient Eastern Desert Dwellers is now inhabited by the Ababda, who are part of the larger nomadic group of the Beja (Murray 1935; Hobbs 1989; Barnard 2000).

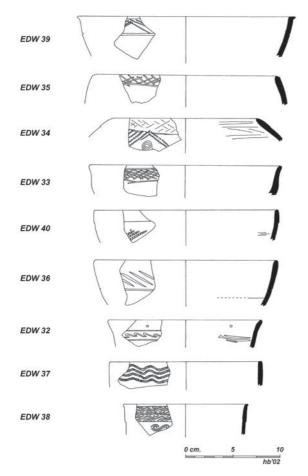


Figure 2. A selection of nine EDW sherds found on the surface in Kab Marfu'a (in the Mons Smaragdus area, Figure 1; see Table 1 for an abbreviated classification of each sherd and Plate XXX for a photograph of EDW 38).

of pottery was demonstrated by the thin aeolian clay deposits on the surface (As and Jacobs 1995, 45). This does not prove, however, that production actually took place there. Most likely EDW found in Berenike, and elsewhere, was produced somewhere in the Eastern Desert proper, either in a few specialized areas as a trade object or anywhere whenever the need occurred. The pottery was almost certainly used throughout the area but it is not clear if its use was limited to a certain group nor if any group limited itself to EDW exclusively. The occurrence of EDW in the Mons Smaragdus area is noteworthy as Olympiodorus states that in his day, the 5th century AD, one needed permission of the king of the Blemmyes (who seemed to have used the title βασιλισκος 'little king') to visit the beryl mines in the desert.

Preliminary results and future research

Questions to be addressed by our research project are, among others, the sources of EDW and its use. As a first step a pilot group of 66 sherds from Berenike and Kab Marfu'a was recorded and classified. A slightly adapted version of the system put forward by Strouhal on the basis of his finds in Wadi Qitna and Kalabsha South was used (Strouhal 1984,

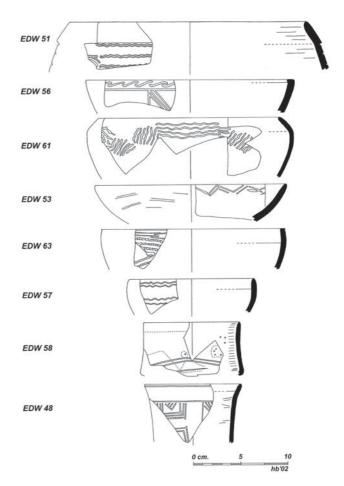


Figure 3. A selection of eight EDW sherds excavated in Berenike (see Figure 1 for the location, Table 1 for an abbreviated classification of each sherd and Plate XXXI for a photograph of EDW 48).

162, 165-168), the most significant difference being the change of form H 3 from 'footed bowl' into 'jar / pot', a category which was absent in the original system as almost all of the sherds are from relatively small cups and bowls.⁶

Low magnification study of the fabrics resulted in the identification of three and possibly four fabrics. Two of these, labelled EDW 1 and EDW 2, are relatively hard with no (EDW 1) or very few (EDW 2) organic inclusions and instead an abundance of poorly sorted, coarse white-transparent and blue-black quartz particles (sand). Other very similar fabrics could not readily be assigned to either EDW 1 or EDW 2, but are likely to belong to the same ware type. A few sherds had small shiny flakes of golden-yellow mica, best visible on the surfaces (EDW 3?), while others were made of silt, probably from the Nile Valley. A summary of the records of nine sherds from Kab Marfu'a and eight sherds from Berenike are presented here as an example (Figures 2-3, Table 1, Colour plates XXX-XXXI).

⁶ Together with the 'suspending bowl' (which has holes just below the rim presumably to be suspended or carried) footed bowls are now classified as H 2d.



Table 1. Summary of the characteristics of a selection of Eastern Desert Ware from Kab Marfu'a (in the Mons Smaragdus area) and Berenike.

Number	Form	Decoration	Fabric	Parallels			
Kab Marfu'a							
EDW 39	H 2c	D 2	EDW 1	EDW 36			
EDW 35	H 2a	D 2	EDW 1	EDW 33			
EDW 34	H 3	D 7	EDW 1	EDW 49			
EDW 33	H 2b	D 2	EDW 1	EDW 35			
EDW 40	H 2b	D 0	unclassified				
EDW 36	H 2c	D 2	unclassified	EDW 39			
EDW 32	H 2d	D 2	EDW 2				
EDW 37	H 1b	D 2	EDW 2	Hayes 1996, Fig. 6-19/5			
EDW 38	H 1c	D 3	EDW 2				
Berenike							
EDW 51	H 3	D 0	unclassified				
EDW 56	H 2b	D 6	unclassified	Kromer 1967, Abb. 30-1			
EDW 61	H 2a	D 8	unclassified	Strouhal 1984, Fig. 128 (P 1303a)			
EDW 53	Н9	D 2	EDW 3 ?	Kromer 1967, Abb. 31-6			
EDW 63	H 2b	D 8	EDW 1	Kromer 1967, Abb. 30-5			
EDW 57	H 2b	D 3	unclassified	Kromer 1967, Abb. 31-2			
				Badawi 1976, Abb. 12-2			
EDW 58	H 1b	D 3	unclassified				
EDW 48	H 1c	D 6	EDW 2	EDW 20, Hayes 1996, Fig. 6-15/2			

The next step will include the following destructive research techniques: petrologic thin-sectioning, which will more firmly establish the different fabrics; gas chromatography coupled with mass spectrometry (GC-MS), to analyse fatty acid residues in the sherds;8 and inductively coupled plasma mass spectrometry (ICP-MS), which will produce trace metal fingerprints of the different fabrics. The results can be combined with earlier comparable research (Strouhal 1984, 195-200) and all information will be entered into a relational database (using FileMaker Pro 5.5) which will become available on the project's website.9 Analysis of this data should reveal some of the culture of the people who produced and used EDW and who are now tentatively identified as the Eastern Desert Dwellers. This may well turn out not to be a homogenous group, as is suggested by the tentative, macroscopic examination of their pottery, nor to coincide with any of the groups mentioned in the historical sources. Additional information and material have already been made

available by several projects active in the region, ¹⁰ and more would be very welcome. ¹¹

Bibliography

As, A. van, and L. F. H. C. Jacobs 1995. 'Archaeo-ceramological survey', in S. E. Sidebotham and W. Z. Wendrich (eds). Berenike 1994. Preliminary report of the 1994 excavations at Berenike (Egyptian Red Sea coast) and the survey of the Eastern Desert. Leiden, 45.

Badawi, F. A. 1976. Die Römische Grabfelder von Sayala-Nubien.

Barnard, H. 2000. 'Geneeskunst geïnspireerd door armoede [Medicine inspired by poverty]', Nederlands Tijdschrift voor Geneeskunde 144, 39-41.

Eide, T., T. Hägg, R. H. Pierce and L. Török 1998. Fontes Historiae Nubiorum, textual sources for the history of the Middle Nile region between the eight century BC and the sixth century AD. Volume III. Bergen.

Emery, W. B. and L. P. Kirwan. 1935. The excavations and survey between Wadi es-Sebua and Adindan 1929-31. Cairo.

Hayes, J. W. 1996. 'The pottery', in S. E. Sidebotham and W. Z.

⁷ With the help of Mr. Ram Alkaly (UCLA) thin-sections have been prepared of all sherds in the pilot. These are currently being studied by the author.

⁸ With the help of Dr. Stuart Tyson Smith the fatty-acid residue has been recorded in all sherds of the pilot. The results are currently being analysed by the author.

⁹ A number of test-pages can already be viewed at http://www.barnard.nl/EDWdata/ which is linked to http://www.archbase.com/index.html

¹⁰ Among these are the Berenike Project, the University of Delaware Survey of the Eastern Desert and Excavation of Sikait (Mons Smaragdus), the Egypt Exploration Society's Qasr Ibrim Expedition and the Norwegian Environmental Survey of the Red Sea Mountains in Sudan.

¹¹ Contact H. Barnard; c/o UCLA-NELC, P.O. Box 951511, Los Angeles, CA 90095, USA; wendrich@barnard.nl

- Wendrich (eds). Berenike 1995. Preliminary report of the 1995 excavations at Berenike (Egyptian Red Sea coast) and the survey of the Eastern Desert. Leiden, 147-178.
- Hobbs, J. 1989. Bedouin life in the Egyptian Wilderness. Cairo.
- Kromer, K. 1967. Römische Weinstuben in Sayala (Unternubien). Vienna.
- Magid, A. A., R. H. Pierce and K. Krzywinski 1995. "Test excavation in the southern Red Sea Hills (Sudan): culural linkages to the north', Archéologie du Nil Moyen 7, 163-190.
- Murray, G. M. 1935. Sons of Ismael. London.
- Ricke, H. 1967. Ausgrabungen van Khor-Dehmit bis Bet el-Wali. Chicago.
- Rose, P. J. 1995. 'Report on the handmade sherds', in S. E. Sidebotham and W. Z. Wendrich (eds). Berenike 1994. Preliminary report of the 1994 excavations at Berenike (Egyptian Red Sea coast) and the survey of the Eastern Desert. Leiden, 41-43.
- Sadr, K. 1994. 'Preliminary report on an archaeological reconnaissance in the Eastern Desert, southeast Egypt', in C. Bonnet (ed.). Études Nubiennes. Actes du VII^e congrès international d'études nubiennes, 3-8 septembre 1990. Volume II, Neuchatel, 9.
- Sadr, K., Alf. Castiglioni and Ang. Castiglioni 1995. 'Nubian Desert archaeology: a preliminary view', Archéologie du Nil Moyen 7, 203-235.
- Sidebotham, S. E. 1995. 'Historical sources', in S. E. Sidebotham and W. Z. Wendrich (eds). Berenike 1994. Preliminary report of the 1994 excavations at Berenike (Egyptian Red Sea coast) and the survey of the Eastern Desert. Leiden, 5-8.
- Sidebotham, S. E., H. Barnard and G. Pyke (forth.). 'Five enigmatic late Roman settlements in the Eastern Desert', *Journal of Egyptian Archaeology*.
- Sidebotham, S. E., H. Barnard and L. A. Pintozzi (forth.). 'Kab Marfu'a: a gem in the desert', *Egyptian Archaeology*.
- Sidebotham, S. E. and W. Z. Wendrich 1996. 'Berenike: Roman Egypt's maritime gateway to Arabia and India', Egyptian Archaeology 8, 15-18.
- Sidebotham, S. E. and W. Z. Wendrich 1999. 'Interpretative summary and conclusion', in S. E. Sidebotham and W. Z. Wendrich (eds). Berenike 1997. Report of the 1997 excavations at Berenike and the survey of the Egyptian Eastern Desert, including excavations at Shenshef. Leiden, 452-453.
- Sidebotham, S. E. and W. Z. Wendrich 2001. 'Berenike, Roms tor am Roten Meer nach Arabien und Indien', Antike Welt 32, 3, 251-263.
- Strouhal, E. 1984. Wadi Qitna and Kalabsha-South. Prague.
- Tomber, R. S. 1998. 'The pottery', in S. E. Sidebotham and W. Z. Wendrich (eds). Berenike 1996. Report of the 1996 excavations at Berenike (Egyptian Red Sea coast) and the survey of the Eastern Desert. Leiden, 163-180.
- Tomber, R. S. 1999. 'The pottery', in S. E. Sidebotham and W. Z. Wendrich (eds). Berenike 1997. Report of the 1997 excavations at Berenike and the survey of the Egyptian Eastern Desert, including excavations at Shenshef. Leiden, 123-159.
- Updegraff, R. T. (with additional remarks by L. Török) 1988. 'The Blemmyes I, the rise of the Blemmyes and the Roman withdrawal from Nubia under Diocletian', *Augstieg und Niedergang der römischen Welt 2.10.1.*, 44-106.





Plate XXX. Eastern Desert Ware. A sherd of EDW 38.



Plate XXXI. Eastern Desert Ware. A sherd of EDW 48.