

SUDAN & NUBIA

The Sudan Archaeological Research Society



Bulletin No. 17

2013

Contents		Dangeil 2012: Sacred Ram – Avatar of the God Amun Julie Anderson and Salah Mohamed Ahmed	70
Reports		Dangeil, A Preliminary Report on the Petrography Meredith Brand	78
Lithic Material from the Late Neolithic Site of es-Sour, Central Sudan Azhari Mustafa Sadig	2	A Third Season of Rescue Excavations in the Meroitic Cemetery at Berber, October 2012: Preliminary Report	90
'Pharaonic' Sites in the Batn el-Hajar – the 'Archaeological Survey of Sudanese Nubia' Revisited. <i>David N. Edwards and A. J. Mills</i>	8	Mahmoud Suliman Bashir Jawgul – A Village Between Towers Mariusz Drzewiecki and Piotr Maliński	101
A Note on the Akasha Rock-Inscriptions [21-S-29] <i>Vivian Davies</i>	17	Fortress at Tinare in the Northern El-Mahas	109
Creating a Virtual Reconstruction of the Seti I Inscription at Jebel Dosha Susie Green	18	Project (ASDASP), the Rescue Excavation Results	113
Archaeobotanical Investigations at the Gala Abu Ahmed Fortress in Lower Wadi Howar, Northern Sudan		on the Western Bank of the Atbara: Preliminary Report Murtada Bushara Mohamed, Mohammed Saad Abdalah, Sami Elamien Mohammed and Zaki aldien Mahmoud	t
The Site and the Findings Friederike Jesse	24	Archaeological, Ethnographical and Ecological Project of El-Ga'ab Basin in Western Dongola: A Report on the Second Season 2010	124
Phytoliths on Grinding Stones and Wood Charcoal Analysis Barbara Eichhorn	28	Yahia Fadl Tahir Surveys at the Fifth Cataract and on the Sudan Military	131
The Fruit and Seed Remains Stefanie Kahlheber	33	Railway and excavations at Kawa, 2012-13 Derek A. Welsby	
New Excavations at El-Kurru: Beyond the Napatan Royal Cemetery		Archaeological Survey in El-Metemma area Nada Babiker Mohammed Ibrahim	137
Introduction Geoff Emberling and Rachael J. Dann	42	Archaeological Survey of Aba Island: Preliminary Report Ahmed Hussein Abdel Rahman Adam	142
Investigating Settlement at El-Kurru Geoff Emberling	43	From Nubia to Arizona – and back; or, Reisner comes Home	149
Geophysical Prospection in the Archaeological Settlement of El-Kurru Mohamed Abdelwahab Mohamed-Ali	48	William Y. Adams Miscellaneous	
Coring and Soundings in the El-Kurru Settlement Tim Boaz Bruun Skuldbøl	50		154
Five-sided Corinthian Capitals in the Mortuary Temple at El-Kurru Jack Cheng	54	Brigitte Gratian	154
Geophysical Survey at the El-Kurru cemetery Ed Blinkhorn	56	and Economic History William Y. Adams	
Sedeinga 2012: A Season of Unexpected Discoveries Claude Rilly and Vincent Francigny	61	Front cover: The descendary of Tomb IV T 1 near Sedei under excavation (© V. Francigny / SEDAU).	inga
The Latest Explorations at Usli, Northern Province Miroslav Bárta, Lenka Suková and Vladimír Brůna	66	Sudan & Nubia is a peer-reviewed journal	



The Latest Explorations at Usli, Northern Province

Miroslav Bárta, Lenka Suková and Vladimír Brůna

In 2000, Usli, a site situated some 40km from Jebel Barkal, was briefly visited by the Southern Dongola Reach Survey team headed by Bogdan Żurawski (2000, 285-289; 2003, 383-386). They identified remnants of a sandstone temple (together with sherds of New Kingdom and Napatan pottery) in the vicinity of the modern cemetery (Usli 1), a huge Meroitic/Post-Meroitic tumuli field and several koms dating to Christian times in the area of the modern asphalt road connecting Gabolab and Merowe (Usli 2). Three of the tumuli were excavated in a rescue operation. According to Żurawski, this site, situated on the left bank of the Nile just opposite the huge temple at Hugair Gubli, might be tentatively identified with Tare/Tele, a place with the Bastet temple known from the stelae of Kushite kings Harsiyotef and Nastasen of the 4th century BC (Żurawski 2003, 26; Wicenciak 2005, 262). A bronze statue resembling in its shape perhaps Bastet or Sekhmet was reportedly found by local inhabitants shortly before the Polish team visited the site (Žurawski 2000, 285). In 2006, another Polish team led this time by Michal Bieniada (2006) found here several loci with pottery from Kerma, Napatan, Post-Meroitic and Christian times (including a Napatan pottery workshop and a kiln with Christian pottery), a tumulus and a fragment of sandstone with remnants of hieroglyphic text (Plate 1).



Plate 1. General view of Usli with remains of Temple 1 in the foreground prior to the excavation (photo M. Bárta).

During the first three seasons of the Czech archaeological work, done in close cooperation with the National Corporation for Antiquities and Museums of Sudan¹ in November 2009, February 2010 and February 2013, four principal goals were attained:

- 1) preliminary survey in and around the modern village of Usli where several ancient sites were found which comprised important archaeological remains of ancient occupation starting during the *Kerma Ancien* and extending down to the Meroitic period (Bárta *et al.* 2009),
- 2) documentation and small-scale excavation in the sandstone temple and its vicinity (Usli 1) (Bárta et al. 2009),
- 3) sampling of the floor deposits of the temple (Suková and Lisá 2010),
 - 4) geophysical survey of the site.

In this small contribution, only some preliminary results will be presented.

Archaeological survey

Within the modern village of Usli, three ancient wells with sides lined with sandstone blocks were located. In the immediate vicinity of the mosque, several reused or loose fragments of sandstone blocks lying on the surface were found; at least one of them had been originally decorated. On the edge of the modern settlement, at least two places were identified with fragments of sandstone blocks and surface scatters of Meroitic and Post-Meroitic pottery. The modern Islamic cemetery was found to have been established on the site of an earlier burial ground with graves provided with superstructures in the form of heaped tumuli capped with sandstone blocks or marked by pieces of sandstone laid out on circular, oval, or irregular ground-plans. South east of the modern cemetery, an ancient sandstone quarry that had been reopened in recent times by the local inhabitants was recorded.

In the flat desert plain between the village and the main asphalt road, a scatter of sandstone blocks and remains of column bases and drums made of sandstone were clearly visible over an area covering about 300m by 200m. The excavation carried out in three 10 x 10m squares (with controlled cross-sections in between) revealed parts of the much destroyed architecture of a temple (Temple 1, see Plate 2) consisting most likely of three divided areas; its main axis was oriented from north west to south east, i.e., perpendicular to the local course of the Nile. Its floors had been paved with rather irregular blocks of relatively soft sandstone. At one place (between Squares 1 and 2), the floor was found to contain a reused column drum 800mm in diameter (Plate 3) which might have derived from a monumental structure predating the construction of Temple 1 (cf. Spence et al. 2009, 39, pl. 2). Furthermore, the remains of white paint (or whitewash) on the surfaces of numerous of the paving blocks indicate that the floor must have been originally painted (white-washed). The temple had been almost completely

sub-programme Research of ancient Egyptian civilisation. Cultural and political adaptation of the North African civilisations in ancient history (5000 B.C.–1000 A.D.). The geophysical survey costs were kindly sponsored by Pharmedex s.r.o. Company.

¹ We would like to thank the National Corporation for Antiquities and Museums for assistance and support rendered to our team in connection with the exploration at Usli since 2009. This study was written within the Programme for the Development of Fields of Study at Charles University, No. P14 Archaeology of non-European regions,



Plate 2. View of Temple 1 after first year of excavation in 2009 (photo M. Bárta).



Plate 3. Temple 1, Square 2 and cross-section with the reused column (photo M. Bárta).

denuded – its walls were preserved to a height of only about half a metre. Originally, the walls of the temple bore reliefs and hieroglyphic texts; these have been preserved only as small fragments.

In spite of the fact that only a small portion of the temple has been excavated so far, its arrangement seems to correspond to the typical form of a New Kingdom temple, consisting of an entrance pylon, a colonnaded open court-yard, a hypostyle hall, and a sanctuary. Originally, the temple might have been 15-20m wide; its length might be estimated at between 30m to perhaps 50m. In the area excavated so far, no traces of the entrance pylon were found.

Among the most significant individual finds is a fragment of an almost life-size royal statue made of granodiorite.² It was found in Square 1, standing on the paved floor and originally facing in a south-easterly direction. Of the statue, only the base (with a rounded front) and the feet of a striding male king remained (Plate 4). The dimensions of the preserved fragment are $600 \times 320 \times 180$ mm. On the back pillar, remains of a hieroglyphic inscriptions ...p mrj-Ra '...p,



Plate 4. Temple 1, Square 1, statue of a king as found in situ (photo M. Bárta).

beloved of Ra' are cut in incised relief. The statue, although badly damaged, seems to corroborate the dating of the temple to the New Kingdom.

Geophysical survey

In February 2013, a geophysical survey was carried out aiming to explore the presence and extent of any underlying architecture in the vicinity of Temple 1 partly explored during the 2009 and 2010 field seasons. With respect to the character of the archaeological strata, architecture in sandstone, mud brick and burnt brick³ covered by *c.* 400mm deposits of windblown sand, occupation layers and rubble,⁴ magnetometry was selected as the ideally suited method for the present site. The magnetic survey was carried out in co-operation with the Polish Academy of Sciences in Warsaw, coordinated by T. Herbich and represented by R. S. Ryndziewicz and D. W. Swiech. The survey covered an area of 6.12ha and was performed with a Geoscan Research FM 256 Fluxgate Gradiometer ideally suited for the local conditions.

The magnetometric survey revealed an extensive and complex agglomeration of structures to the north/north east of Temple 1, the most remarkable amongst which is a large (ϵ . 30 x 40m) building probably of a palatial type oriented north-south, a smaller brick temple (Temple 2) to the west of Temple 1, and various other anomalies which may have archaeological potential (see Plate 5). A more detailed report on the discoveries will be available after evaluation of the data.

Archaeological potential of, and threats to, the antiquities located in the research area


The geophysical survey and other methods applied in the exploration of the concession area during the three field

² Another fragment of a granodiorite statue was reportedly found in the area of the temple before 2010 during a cursory visit to the site by an inspection group from NCAM (Mahmoud Suliman, pers. comm. 2010).

³ The existence of both mud-brick and burnt-brick architecture was indicated by the darker colouring of the desert surface at certain places as well as by occasional finds of bricks in the delimited area.

⁴ The depth of the overlying deposits was ascertained during previous fieldwork.





seasons revealed the marked complexity and archaeological potential of the studied site. A careful excavation of the area, which can be planned with great precision on the basis of the varied types of documentation collected up to the present, will certainly bring important data that may extend our knowledge of the social, cultural, and political development during the main periods of Sudan's past. Despite the preliminary nature of our findings, its seems likely that the history of the site can be dated as far back as the New Kingdom with subsequent historical horizons present.

However, as the site is located in an area undergoing a certain degree of development, the exploration of the site has to proceed hand in hand with measures ensuring an effective protection of the cultural heritage localised on this site which is threatened by a number of factors (see Plate 6). These include, *inter alia*:

planned irrigation schemes in the Northern Province

establishment of desert tracks across the site, used by 4WD vehicles and trucks

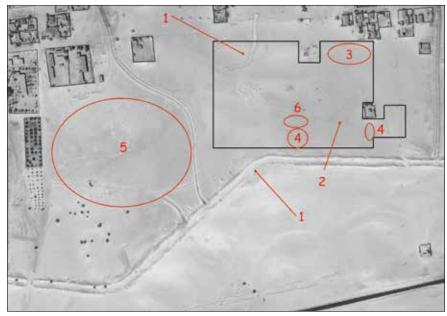


Plate 6. View of the area submitted to archaeological reconnaissance during the 2013 field campaign with marked locations of the varied types of damage and threats to the antiquities of the site: 1 – dug-out water canal that is to convey water from the Merowe Dam; 2 – one of the desert roads cutting across the core of the site (used by 4WD and trucks); 3 – site of planned construction of a residential building (?); 4 – rubbish dumps established on the site between 2009 and 2013; 5 – modern cemetery established and expanding on the site of an earlier burial site with tumuli and graves with low superstructures; 6 – disturbance of the site by illegal diggings for antiquities (V. Brůna and L. Suková, 2013; background QuickBird 2010).

planned construction of residential housing use of some parts of the site as a rubbish dump extension of the modern cemetery established on the site of an earlier burial ground

illegal digging for antiquities by local inhabitants

While the last of the threats may be reduced by the return of the antiquities guard to the site, the complexity and interconnection of the former five threats, resulting from the development of the area, may require careful (re-)planning and measures to be taken on the part of the local as well as regional authorities.

Bibliography

- Bárta, M., L. Bareš, V. Brůna, L. Hegrlík, A. Kosinová, J. Melzer, L. Suková 2009 (unpublished). *Preliminary Report on the Excavation at Usli, North Sudan (November 10–24, 2009)*. Khartoum, 13pp.
- Bieniada, M. E. 2006. 'Archaeological Reconnaissance in the Nuba Mountains and in Merowe – Debba region, winter 2005/2006', http://www.archeologia.bieniada.pl/excavations/sudan%20eng-lish%20version.html.
- Brůna, V. 2009 (unpublished). Archeologická mapa lokality Usli, Sudan. Khartoum, 7pp.
- Spence, K., P. Rose, J. Bunbury, A. Clapham, P. Collet, G. Smith and N. Soderberg 2009. 'Fieldwork at Sesebi, 2009', Sudan & Nubia 13, 38-46.
- Suková, L. and L. Lisá 2010 (unpublished). Report on the Geoarchaeological Research (Sample-taking) at Usli and Study Trip to the Area of and Beyond Abu Hamid (7th–14th February 2010). Khartoum, 9pp.
- Wicenciak, U. 2005. 'Centres of the Amun Cult Between the Third and Fourth Nile Cataracts and the Coronation Journey of the Kushite Rulers', Gdańsk Archaeological Museum, African Reports 3, 251-264.
- Zurawski, B. 2000. 'Dongola Reach. The Southern Dongola Reach Survey Report on Fieldwork in 2000', *Polish Archaeology in the Mediterranean* XII: Reports 2000, Warsaw 2001, 281-290.
- Zurawski, B. 2003. Survey and Excavations between Old Dongola and ez-Zuma. Southern Dongola Reach of the Nile from Prehistory to 1820 AD Based on the Fieldwork Conducted in 1997-2003 by the Polish Archaeological Joint Expedition to the Middle Nile (NUBIA II: Southern Dongola Reach Survey 1). Warsaw.



Gabati


A Meroitic, Post-Meroitic and Medieval Cemetery in Central Sudan. Vol. 2: The Physical Anthropology

by Margaret A. Judd, with a contribution by David N. Edwards London 2012

xii + 208 pages, 110 tables, 15 figures, 66 maps, 73 colour plates ISBN 978 1 901169 19 7

The cemetery at Gabati, dating from the Meroitic, post-Meroitic and Christian periods was excavated in advance of road construction in 1994-5, the detailed report being published by SARS in 1998. This complementary volume provides an in-depth analysis of the human remains. A final chapter, a contribution from David Edwards, the field director of the project, in conjunction with Judd, assesses the archaeological results in light of continuing research in the region over the last decade and more.

Retail price £33. Available to members at the discount price of £29. Please add £3.50 (Overseas £5.50) for postage and packing.




Sudan's First Railway The Gordon Relief Expedition and The Dongola Campaign

by Derek A. Welsby

London 2011

149 pages, 6 tables, 47 figures, 173 colour and 19 b&w plates ISBN 978 1 901169 1 89


Begun in 1875 by the Egyptian khedive, Ismail Pasha, the railway played an important role during the Gordon Relief Expedition of 1884-5 and Kitchener's Dongola Campaign in 1896. It was abandoned and cannibalised to build other railways in Sudan during the first decade of the 20th century. For much of its course it runs through the desert and in those areas the roadbed, the associated military installations and the innumerable construction camps are extremely well preserved. This book is the result of a photographic survey of these installations together with the detailed archaeological surveys undertaken within them. A report on the artefacts, which includes personal equipment, ammunition, fragments of rolling stock, bottles, tins and ceramics, completes the volume.



Retail price £22. Available to members at the discounted price of £20 (p&p £2.50, overseas £5.50).



Khartoum. The Republican Palace, once the Governor General's residence, in 1968 (photo SARS Hawkes Archive HAW P091.01).



Khartoum. The Anglican cathedral in 1968. Now minus its bell tower it houses the Republican Palace Museum (photo SARS Hawkes Archive HAW P090.01).